

SOUTH WEST HERTFORDSHIRE JOINT STRATEGIC PLAN

STATEMENT OF COMMON GROUND - V2.0

between

Dacorum Borough Council
Hertsmere Borough Council
St Albans City & District Council
Three Rivers District Council
Watford Borough Council
Hertfordshire County Council

August 2021













CONTENTS

- 1.0 INTRODUCTION
- 2.0 BACKGROUND AND STRUCTURE
- 3.0 LOCATION SOUTH WEST HERTFORDSHIRE
- 4.0 KEY STRATEGIC MATTERS
- 5.0 MANAGING NEED
- 6.0 OTHER STRATEGIC MATTERS

Appendix 1 Memorandum of Understanding

Appendix 2 Statement of Common Ground (officer version)

Appendix 3 Planning Practice Guidance advice

Appendix 4 Governance structure

1.0 INTRODUCTION

- 1.1 The five South West Hertfordshire Local Planning Authorities of Dacorum Borough Council, St Albans City & District Council, Three Rivers District Council, Hertsmere Borough Council and Watford Borough Council, together with Hertfordshire County Council and known collectively as 6JSPA, have agreed to prepare a new Joint Strategic Plan (JSP) for South West Hertfordshire (SWH).
- 1.2 6JSPA have agreed this second Statement of Common Ground (SCG) which is the third in a series of documents that has been prepared by them to assist them in the preparation of the JSP. This SCG will establish the areas of common strategic interest within which 6JSPA will work together to prepare the JSP, and the methodology that they will use to prepare it.
- 1.3 Although this SCG has been prepared to support the Duty to Cooperate (DtC), as currently required by national planning policy, it is acknowledged that Government is currently reviewing the role of the DtC. Should the role of the DtC be amended, or removed, any resultant impact on the JSP will be reflected in future versions of this SCG.
- 1.4 This SCG also sets out the project management arrangements for the JSP. This is an iterative process with this SCG to be used by 6JSPA as a 'precommencement' commitment document for the JSP.
- 1.5 This SCG initiates the formal process for preparing the JSP. Each Local Planning Authority have agreed to update their Local Development Schemes (LDS) to reflect this new portfolio approach to plan making across South West Hertfordshire.

2.0 BACKGROUND AND STRUCTURE

- 2.1 Under the 2021 National Planning Policy Framework (2021 NPPF), local planning authorities are expected to produce, maintain and keep up to date a Statement of Common Ground (SCG) to highlight agreement on cross boundary strategic issues with neighbouring authorities and other relevant bodies.¹
- 2.2 In addition, the 2021 NPPF sets out a number of soundness tests against which local plans should be assessed at the examination stage. Of relevance to this SCG, and as set out in paragraph 35 of the 2021 NPPF, these tests include a requirement that Local Plans are:

"informed by agreements with other authorities, so that unmet need from neighbouring areas is accommodated where it is practical to do so and is consistent with achieving sustainable development; and

¹ National Planning Policy Framework, July 2021, para 27

based on effective joint working on cross-boundary strategic matters that have been dealt with rather than deferred, as evidenced by the statement of common ground."

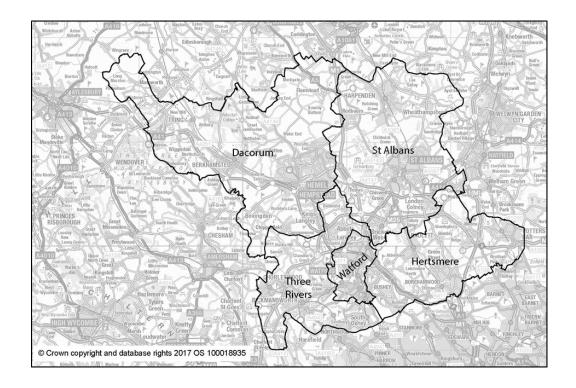
- 2.3 In accordance with this guidance, 6JSPA, agreed a Memorandum of Understanding (MoU) on joint strategic planning in January 2018 (attached as **Appendix 1**). This MoU set out how initial cooperation between 6JSPA would be managed in respect of strategic planning issues.
- 2.4 This MoU was followed by an initial Statement of Common Ground on strategic planning issues that was signed by Officers in February 2019 (attached as **Appendix 2**).
- 2.5 The Government's current advice on the structure of a SCG is principally set out in the Planning Practice Guidance¹(PPG), (attached as **Appendix 3**, which sets out the relevant parts of the PPG and the National Planning Policy Framework). This SCG has been prepared in accordance with this guidance.

3.0 LOCATION – SOUTH WEST HERTFORDSHIRE

- 3.1 SWH area covers the administrative areas of Dacorum Borough Council, Hertsmere Borough Council, St Albans City and District Council, Three Rivers District Council and Watford Borough Council.
- 3.2 This geography is based on the agreed approach that the five Local Planning Authority areas constitute a single South West Hertfordshire Housing Market Area (HMA) and Functional Economic Market Area (FEMA). The geographical extent of SWH is set out on Map 1 below.

Map 1: South West Hertfordshire

¹ Paragraph: 003 Reference ID: 61-003-20180913



4.0 KEY STRATEGIC MATTERS

- 4.1 The JSP will provide the strategic context for the statutory development plan portfolio across SWH and will be prepared jointly by all of the parties. Its scope will be focused on the following strategic policy matters that are common across all five local planning areas:
 - 1: **An appropriate spatial strategy for SWH**; distribution of growth, town centre hierarchy;
 - 2: Strategic areas for growth and the role of each;
 - 3: **Strategic housing need** and distribution across SWH, Local Plan requirements and provision;
 - 4: Strategic and long term approach to Green Belt, areas of Outstanding Natural Beauty (AONB) and blue and green infrastructure across SWH;
 - 5: **Strategic employment need** across SWH, Local Plan requirements and provision, including any priorities and spatial implications of the emerging Local Industrial Strategy;

- 6: **Strategic transport and infrastructure priorities** across SWH to support sustainable and good growth, Local Plan requirements and provision;
- 7: Climate change mitigation and energy use;
- 8: **Cross-cutting themes:** including zero carbon, promoting social cohesion; healthy and inclusive growth; high quality development and design; supporting sustainable development; and
- 9: **Implementation and Monitoring Framework** for the above
- 4.2 Planning for minerals and waste in Hertfordshire is the responsibility of Hertfordshire County Council. This is managed through separate local planning processes and will therefore not be part of the JSP. A separate SCG will be prepared to help manage the strategic minerals and waste planning matters.

5.0 MANAGING NEED

- 5.1 It is proposed that infrastructure, housing and employment need and requirements will be managed on a SWH basis with the distribution across the SWH area reflecting the JSP's vision, shared spatial strategy and priorities. Although preparation of the JSP will be steered through the Strategic Planning Members Group, decision-making will remain the responsibility of the individual members of 6JSPA.
- 5.2 To facilitate this approach, the JSP will be founded on a robust and proportionate evidence base prepared for SWH as a whole, to give a clear understanding of strategic housing and economic needs, infrastructure capacities, constraints and opportunities and environmental constraints and characteristics.
 - Strategic Housing and Employment Need, Plan Requirements and Provision
- 5.3 The JSP will set out the total identified housing and employment requirement for SWH for the agreed plan period, and the apportionment for each Local Planning Authority area.
- 5.4 The JSP will also identify broad locations for strategic housing and economic growth across SWH, taking account of the agreed JSP vision and objectives, the opportunities offered by infrastructure investment, environmental constraints and economic growth forecasts.
- 5.5 The calculation of housing need figures will be based upon the Government's standard method for calculating housing need published on 16 December 2020.
- 5.6 The evidence to support the JSP will build on the existing economic evidence base, as well as the emerging Local Industrial Strategy (LIS), to assess the strategic suitability of all existing employment sites, along with any other areas,

including any Strategic Areas of Growth, to assess and strategically plan for the future employment needs of SWH.

Strategic Infrastructure Need and Provision

- 5.7 Strategic infrastructure needs and priorities across SWH will be one of the key determinants of the agreed spatial strategy and the locations of the emerging Strategic Areas of Growth.
- 5.8 The approach to strategic transport infrastructure will be based on the following guiding principles as set out in Hertfordshire's Local Transport Plan 2018 2031:
 - Modal shift and encouraging active travel;
 - Integration of land use and transport planning;
 - · Application and adoption of technology; and
 - Cost effective delivery and maintenance.
- 5.9 As with housing and employment needs, the evidence to support the JSP will build on the existing infrastructure evidence base and will assess the strategic suitability of any existing and proposed sustainable transport corridors, along with any strategic areas of growth, to assess and strategically plan for the future infrastructure needs of SWH. Working with the Hertfordshire Growth Board (HGB) and infrastructure providers, this work will also assist in identifying and supporting any SWH strategic infrastructure funding opportunities

Strategic approach to Green Belt, Areas of Outstanding Natural Beauty and Green and Blue Infrastructure

- 5.10 Green Belt (Metropolitan Green Belt) and landscape (Chilterns Area of Outstanding Natural Beauty) designations apply to the majority of the SWH area it is also home to the Chilterns Beechwoods Special Area of Conservation which is protected under the Conservation of Habitats and Species Regulations 2017 (as amended).
- 5.11 The evidence to support the JSP will assess the existing Green Belt across SWH, along with any Strategic Areas of Growth, to assess and strategically plan for the future Green Belt requirements of SWH.
- 5.12 The JSP will also set out a strategic approach to Green and Blue infrastructure.

6.0 OTHER STRATEGIC MATTERS

6.1 It is intended that the emerging JSP will provide the 'effective strategic planning mechanism' to ensure compliance with the requirements of the DtC, with the existing joint work, evidence base and already established shared governance demonstrating that cooperation is proactive, positive and ongoing.

Relationship of the JSP to current or future Local Plans

- 6.2 While the JSP will be a jointly prepared and adopted strategic planning framework intended to form part of part 1 of the development plan, each Local Planning Authority will maintain responsibility for preparing appropriately detailed Development Plan Documents (DPD's) and/or part 2 Local Plan(s). These documents will provide more detailed planning and place shaping policies, particular in relation to the delivery of the Strategic Areas for Growth.
- 6.3 The suite of local planning documents required to deliver the JSP will be prepared in alignment so that it could reflect the emerging spatial strategy. However, whilst the JSP is being prepared there is a need to ensure that there continues to be a planning framework, particularly to meet five to 10 year land supply requirements. The transition from relying on individual Local Plans to the new planning portfolio (including the JSP) is therefore being managed through the current Local Plan review process across the five Local Planning Authorities.

Other Strategic Matters

- 6.4 6JSPA agree that all Local Plans, where adopted before the JSP is adopted, will be reviewed at the earliest practicable time after the JSP is adopted in order to achieve conformity with the JSP.
- 6.5 Functional housing and economic relationships exist beyond the HMA / FEMA. At this stage, it is proposed that strategic issues in relation to these areas are to be addressed as follows:

Greater London

6.6 Liaison and cooperation with The Greater London Authority, Transport for London, as well as any adjoining North London authorities will continue to be undertaken directly by the relevant Local Planning Authorities themselves. As the JSP emerges, the delivery body of the JSP will engage on behalf of 6JSPA both as a collective and individual authorities. Future arrangements will be reviewed on an annual basis and agreed by 6JSPA.

Central Bedfordshire Council, Buckinghamshire Council, Welwyn & Hatfield District Council

- 6.7 Initially, 6JSPA will seek to enter into individual MoUs with these Local Planning Authorities (to be negotiated) as appropriate, with 6JSPA also needing to engage collectively as the JSP emerges.
- 6.8 This will be approached on the basis that:
 - the defined SWH area is accepted by the adjoining Local Planning Authorities as an appropriate HMA / FEMA; and
 - there is currently no intention, or reasonable prospect, of transferring development requirements and provision between the SWH area and other adjoining Local Planning Authority areas, however defined. However, this is subject to further testing as part of the evidence that will

support the JSP. Should this evidence conclude that some of the SWH development needs will need to be met from outside SWH, and should this position be supported by the adjoining affected Local Planning Authority, this position may need to be revisited.

- 6.9 In terms of other relevant Statements of Common Ground, separate Statements will be prepared to support the current Local Plan review processes across SWH. Future versions of this SCG will need to be cognisant of these Statements where they are relevant to the JSP.
- 6.10 There are no other strategic matters to be addressed.

7.0 JSP TIMELINE

- 7.1 Key milestones for preparing the JSP are set out below. A detailed work programme has been agreed by the Strategic Planning Members Group (SPMG) to help manage the preparation of the JSP and to ensure it continues to be treated as a priority by 6JSPA.
- 7.2 Key milestones for preparing the JSP are set out below.

Autumn 2021: 6JSPA endorse the first stage Statement of Common

Ground

JSP Statement of Community Involvement (SCI) to be

agreed and finalised.

Early 2022: The Draft 'Issues and Options' JSP setting out the Plan's

Vision and Objectives is published for Regulation 18 Consultation, in line with the SCI and agreed JSP

timetable.

Early 2023: The Draft 'Spatial Options' JSP with spatial strategy

options and preferred spatial option is published for

consultation

Early 2024: Final draft version of JSP is published for Regulation 19

Consultation

Mid 2024: JSP submitted for Examination

End 2024: JSP adopted by 6JSPA

8.0 **GOVERNANCE**

8.1 The approved Governance structure for the JSP is contained in the structure chart at **Figure 1**. This comprises the Strategic Planning Member Group (SPMG), Steering Group (SG) and Strategic Planning Officer Group (SPOG) with associated roles and membership.

- 8.2 The JSP governance structure was approved by the Strategic Planning Member Group in February 2021 and is set out in **Appendix 4**.
- 8.3 In summary, the SPMG will set the direction for the plan, scrutinise the work, and agree to recommend approval of the JSP for submission for examination and later adoption by their respective Local Planning Authorities. The SPMG will meet at least every quarter and will review and scrutinise progress on the plan The SPMG will be tasked to approve budgets and sign off annual accounts.
- 8.4 The Steering Group (SG) will ensure that the direction set by the SPMG is integrated into the JSP. The SG will work with the JSP Director and Strategic Planning Officers Group (SPOG) to review the evidence and the draft JSP, provide feedback to their respective Local Planning Authorities and to the SPOG. The SG will meet at least every eight (8) weeks to receive project updates and to provide a corporate and strategic steer to the JSP when appropriate unless a special additional meeting is called.
- 8.5 The Strategic Planning Officers Group (SPOG) will work with the JSP Director to produce the JSP and associated Delivery Plan. Meetings will take place every two to three weeks to develop approaches for the JSP and Delivery Plan, to review the work undertaken and ensure that the project is being delivered in accordance with the agreed delivery timescales. Update reports will be prepared by the JSP Director for the SG and SPMG. These reports will be circulated to SPOG members prior to the SG or SPMG meeting. SPOG members will be required to comment on the reports. Reports will need to be issued five working days before the SG or SPMG meetings.
- 8.6 As required, other officers and external advisers will occasionally be asked to attend meetings of SPMG, SG or SPOG to provide specialist advice on JSP related and Delivery Plan related matters.

Figure 1: SW Herts Joint Strategic Plan Governance Structure

Group	Role	Membership
Hertfordshire Growth Board (HGB)	The HGB will have no statutory or approvals role in the preparation of the JSP. Briefing of the HGB will be the responsibility of the SPMG Chair, supported by the JSP Director	Leaders supported by Chief Executives
SWH Strategic Planning Members Group (SPMG)	The SPMG will set the direction, scrutinise and agree sign-off for individual Council approval of the the JSP.	Political representatives to be either Leader or Portfolio Holder level (as appropriate for each Council) Supported by Senior Officers and JSP Director
JSP Steering Group (SG)	The SG will provide strategic direction for the JSP, supported by SPOG, address key issues and be the key strategic interface with local authorities	Corporate Directors and the JSP Director
Strategic Planning Officers Group (SPOG)	SPOG will work with the JSP Director for daily delivery of the JSP.	Senior Strategic Planning Officers and the JSP Director

9.0 DISPUTE RESOLUTION

- 9.1 In the event that one or more of 6JSPA disagrees with a matter associated with the preparation of the JPS or the content of the emerging JPS, it should be raised initially at the SG. In the event that the matter cannot be resolved at the SG the aggrieved party may escalate the issue to the SPMG. In the event that the matter is escalated to the SPMG a special meeting will be convened with the sole purpose of discussing the matter under dispute. All members of the SPMG must be in attendance for the meeting to proceed. A decision on the matter must be agreed on by all SPMG members present. In the event that there is not unanimity the matter will not be taken forward as part of the JSP.
- 9.2 To minimise the use of the mechanism identified in 9.1 above, all parties will work together to find an acceptable solution as part of the risk management process through the SPOG.

10.0 JSP BUDGET

- 10.1 The cost of producing the JSP, the examination, legal challenges and related costs will be shared equally among 6JSPA.
- 10.2 Budget setting for the following year will be undertaken by September each year for the following financial year. Budgets will need to be approved by the SPMG and then taken to each of the 6JSPA for approval by each individual party as part of their own budget setting procedures. In the event that one or more party does not approve their share of the budget a special meeting of the SPMG will be called where all members will be required to attend to discuss how the JSP will continue to be funded or if the partnership should be discontinued.
- 10.3 The JSP budget will initially be held by Dacorum Borough Council. This arrangement will be kept under review with a 12 month notice being required for change of the budget holder.
- 10.4 Quarterly Budget Updates will be reported to the SG by the JSP Director supported by the budget host party's finance team. An annual budget report will be provided to the SPMG at the end of each financial year for sign off.
- 10.5 In the event of funding opportunities being made available for JSP work or related projects, bids will be submitted to government and the LEP for funding as and when such opportunities become available. These will be led by the JSP Director, supported by the parties and signed off by the SPMG.

11.0 EMPLOYMENT AND MANAGEMENT OF STAFF

11.1 The JSP Director and any additional staff required to deliver the plan will initially be employed and managed by Dacorum Borough Council under Dacorum Borough Council's employment terms and conditions.

- 11.2 Payment of staff, and associated employment costs, will be shared equally among the member authorities in the event of no further government funding. If staff are seconded from a 6JSPA member that has served notice of termination that member of staff will return to that authority on the date of termination.
- 11.3 In the event of a staff member's employment being terminated for any reason, including redundancy, or the staff member being on long term sick, any costs incurred will be shared equally among the parties unless the officer has been seconded. Seconded officers will remain the responsibility of the officer's 'home' authority.
- 11.4 These arrangements will be kept under review with a 12 month notice being required for change in budget or management of JSP employed staff.

12.0 TERMINATION DATE AND REVIEW PROCESS

- 12.1 The preparation of the SCG is an iterative process reflecting the development of both individual local plans and the JSP. The SCG will therefore be reviewed at key stages in the JSP's progress, and at least every two years, with the first review due by 31 March 2023. In addition, the SCG will be updated when each individual local plan is submitted to the Secretary of State for examination.
- 12.2 In the event of a 6JSPA member wishing to withdraw from the JSP process, the withdrawing 6JSPA member will need to provide no less than 12 months' notice written such notice to expire on the 31st March in any year.

13.0 STATUS

13.1 This SCG cannot override the statutory duties and powers of the 6JSPA member and is not enforceable by law. However, the 6JPS agree to the principles set out in this SCG.

Signed by

Signature	Role	Authority	Date
	Leader of Council	Dacorum	
	Chief Executive		
	Leader of Council	Hertsmere	
	Managing Director		
	Leader of Council	St Albans	
	Chief Executive		
		,	
	Leader of Council	Three Rivers	
	Chief Executive		
		,	
	Leader of Council	Watford	
	Managing Director		
	Leader of Council	Hertfordshire County Council	
	Chief Executive		

MEMORANDUM OF UNDERSTANDING FOR STRATEGIC PLANNING IN SOUTH WEST HERTFORDSHIRE

February 2018

STRATEGIC PLANNING IN SOUTH WEST HERTFORDSHIRE

Memorandum of Understanding

between

Dacorum Borough Council
Hertsmere Borough Council
St Albans City & District Council

Three Rivers District Council

Watford Borough Council

Hertfordshire County Council

This Memorandum of Understanding (MoU) sets out how cooperation between the five local planning authorities in South West Hertfordshire and Hertfordshire County Council will be managed in respect of strategic planning issues.

The Localism Act 2011 places a Duty to Cooperate on local planning authorities and county councils¹ (amongst other public sector organisations), requiring them to engage constructively, actively and on an on-going basis in the preparation of plans where this involves strategic matters. Local planning authorities will be tested in relation to legal compliance with the Duty at examination, as well as whether strategic cooperation has resulted in a 'sound' and robust approach to delivering strategic objectives.

The Neighbourhood Planning Act 2017² requires local planning authorities to "identify the strategic priorities for the development and use of land in the authorities' area and set out policies to address those priorities in the development plan documents, taken as a whole. This clause was included to allow greater flexibility in the way that local planning authorities prepare local planning documents, and specifically to support the preparation of 'strategic' local plans, whether prepared individually or jointly with neighbouring authorities. However, several recent announcements from Government on proposed planning reforms indicates strongly that the Government's preferred approach is for strategic priorities to be managed on a joint basis across housing market areas through the use of joint spatial plans.

¹ Localism Act 2011, Section 110.

² Neighbourhood Planning Act Part 1, Section 8

Building on the existing strong foundations of cooperation developed through the Duty to Cooperate, the Local Authorities have agreed to move to a more formal approach to strategic planning. This will be developed through a 'portfolio' of plans, with a Joint Strategic Plan (JSP) setting out strategic spatial and infrastructure priorities that are considered to be of mutual benefit, prepared alongside a suite of Local Plans to manage delivery within each of the local planning areas.

Work on the JSP will be steered within the governance structure of the Joint Member and Officer Board (JMOB) to ensure that it aligns with other strategic priorities. Although the JSP will be prepared on the basis of collaboration, formal decisions on the JSP at key stages in its preparation (identified in each local planning authorities' Local Development Scheme) will be taken by the individual local planning authorities which will continue to retain the statutory local planning duty (as set out in the 2004 Planning and Compulsory Purchase Act and the 2017 Neighbourhood Planning Act).

A Statement of Common Ground (SoCG) will be prepared by the Authorities, setting out the process and timetable for the plan, what local delivery plans will be needed (and how current local plans will be managed through the transition process), governance and working arrangements, and the key evidence needed to support the JSP. Although the focus will be strategic development (housing and economic development) and infrastructure, other strategic priorities may be included where they are required to support delivery of the long term shared vision for South West Hertfordshire. The Statement will be reviewed on an ongoing basis and updated as and when needed. This will form key evidence to support the JSP and individual Local Plans and should therefore be made available on each of the partner authority's websites.

In preparing the JSP, all partners agree to:

- Engage constructively, actively, openly and on an on-going basis in relation to strategic planning matters under the Duty to Cooperate (or equivalent processes);
- Ensure a broad and consistent approach to strategic planning and development issues in South West Hertfordshire;
- Support better alignment between strategic planning, infrastructure and investment priorities in South West Hertfordshire;
- Adhere to the governance structure set out in this document and ensure that activities are delivered, actions are taken and communications are made as required;
- Be accountable for ensuring that the role and responsibilities as agreed in the Statement of Common Ground are adhered to;
- Be open and communicate about concerns, issues and opportunities in respect of collaboration and joint working;
- Act in a timely manner, recognising the time critical nature of consultations, technical projects and plan preparation;
- Adhere to statutory requirements. Comply with applicable laws and standards, data protection and freedom of information requirements;

- Encourage, develop and share best practice in strategic planning matters;
- Ensure adequate resources and staffing are in place to undertake effective collaboration and joint working (resources to be agreed by the South West Hertfordshire Authorities through the Statement of Common Ground).
- Seek to align informal and formal decision making to ensure the completion of key stages works effectively for all partners

Area Covered

For the purposes of this MoU the geographic area of South West Hertfordshire applies to the administrative areas of Dacorum Borough Council, Hertsmere Borough Council, St Albans City & District Council, Three Rivers District Council and Watford Borough Council.

Status

This MoU cannot override the statutory duties and powers of the parties and is not enforceable by law. However, the parties agree to the principles set out in this MoU.

This MoU is not a development plan, nor a legally binding document, but will be used in the consideration of how the local authorities have jointly approached strategic planning issues and legal compliance with the Duty to Cooperate.

This MoU may be supported by other documentation, and other subject specific MoUs, which set out in more detail how the parties will work together to tackle more detailed matters with respect to strategic planning in South West Hertfordshire.

It is accepted that an individual party or group of parties that are signatories to this MoU may also be signatories to other MoUs between themselves, or with other parties outside South West Hertfordshire in respect of the Duty to Cooperate.

Key outputs of this MoU are:

- A Joint Strategic Plan (JSP) setting out strategic spatial and infrastructure priorities across South West Hertfordshire;
- A Delivery Strategy setting out how the strategic policy framework of the JSP will be delivered, accompanied by a risk assessment and risk management plan;
- A Statement of Common Ground setting out how a JSP will be delivered, what the evidence base is, including identification of various development needs;
- A JSP monitoring process to chart and monitor delivery of the JSP.

Governance, Roles and Responsibilities

Preparation of the Joint Spatial Plan and associated Delivery Strategy will be steered under the governance arrangements of a Joint Member and Officer Board (JMOB). Formal decisions on the JSP at key stages (to be set out in individual Local Development Schemes) will be taken by individual Local Planning Authorities on the advice and recommendations of JMOB. The JMOB will comprise the Leader and the Chief Executive (or equivalent) from each of the District/Borough authorities and the Portfolio Holder and Lead Planning Officer from Hertfordshire County Council.

A Strategic Planning Members Group (SPMG) will be accountable for the overall project management of the JSP, supported by a Strategic Planning Officers Group (SPOG). The SPMG will comprise political representatives from each of the partners (to be appointed by individual authorities) with appropriate authority to make key decisions on progress with the SoCG and JSP. The SPOG will comprise the Heads of Service (or equivalent) from each of the partner authorities, and the lead officer for strategic planning.

'Task and finish' groups will be used to develop specific policy areas, to be identified by the SPMG as and when needed.

Terms of Reference for all groups will be established, setting out the roles, responsibilities and administration. These will be agreed by all partners and reviewed annually to ensure they remain relevant.

Local authorities should ensure that adequate resources are provided in order to undertake the joint work programme as set out in the Statement of Common Ground. Additional resources may be provided by other relevant bodies, as agreed to undertake specified tasks under the work programme.

Review of the MoU

This MoU is effective from the date it is signed by the Chief Executive and Leaders of all parties. It will be reviewed as and when indicated through the Statement of Common Ground.

Table of Signatories

Signature	Role	Authority	Date
	Leader of Council		
	Chief Executive		

APPENDIX 2

<u>South West Hertfordshire (SWH) Draft Statement of Common Ground (SoCG) –</u> February 2019 - FINAL

13.0 INTRODUCTION AND BACKGROUND

- 1.1 In February 2017, and as part of the Housing White Paper on 'Fixing our Broken Housing Market', the Government introduced the proposition that all Local Planning Authorities (LPAs) be required to prepare a 'Statement of Common Ground' (SCG) to strengthen the Duty to Cooperate and help manage strategic planning matters across local authority areas. The Government's objectives of the proposal were to:
 - increase certainty and transparency, earlier on in the plan-making process, on where effective co-operation is and is not happening;
 - encourage all local planning authorities, regardless of their stage in planmaking, to co-operate effectively and seek agreement on strategic crossboundary issues, including planning for the wider area's housing need; and
 - help local planning authorities demonstrate evidence of co-operation by setting clearer and more consistent expectations as to how co-operation in plan-making should be approached and documented.
- 1.2 The revised National Planning Policy Framework (NPPF), issued in July 2018, implemented the Housing White Paper's plan. In particular, paragraph 27 of the revised NPPF states that

"In order to demonstrate effective and on-going joint working, strategic policy making authorities should prepare and maintain one or more statements of common ground, documenting the cross-boundary matters being addressed and progress in cooperating to address these."

1.3 Paragraph 35 of the NPPF goes on to set out the soundness tests against which local plans are assessed at the examination stage, and proposes a strengthening of the positively prepared and effective soundness tests so that local plans are:

"informed by agreements with other authorities, so that unmet need from neighbouring areas is accommodated where it is practical to do so and is consistent with achieving sustainable development; and

based on effective joint working on cross-boundary strategic matters that have been dealt with rather than deferred, as evidenced by a statement of common ground."

- 1.4 In accordance with this guidance, the South West Hertfordshire Local Planning Authorities of Dacorum Borough Council, St Albans City & District Council, Three Rivers Borough Council, Hertsmere Borough Council and Watford Borough Council, together with Hertfordshire County Council, agreed a Memorandum of Understanding (MoU) on joint strategic planning in January 2018 (refer **Appendix 1** of this SoCG).
- 1.5 This MoU sets out how cooperation between the five LPA's along with Hertfordshire County Council will be managed in respect of strategic planning issues.
- 1.6 Of relevance to this SoCG, the MoU includes a commitment to:
 - A Joint Strategic Plan (JSP) setting out strategic spatial and infrastructure priorities across South West Hertfordshire; and
 - A Statement of Common Ground setting out how a JSP will be delivered, what the evidence base is, including identification of various development needs.

Statement of Common Ground Structure

1.6 The Government's current advice on the structure of a SoCG is principally set out in the Planning Practice Guidance¹, (refer to **Appendix 2** of this SoCG which sets out the relevant parts of the PPG and the National Planning Policy Framework). This SoCG has been prepared in accordance with this guidance.

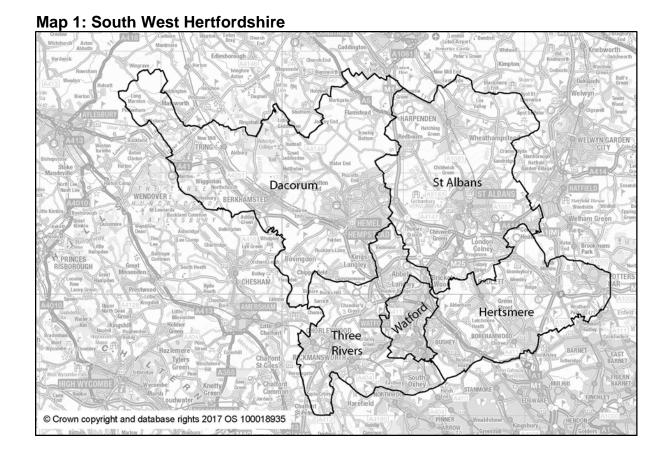
2.0 LOCATION – SOUTH WEST HERTFORDSHIRE

- 2.1 This South West Hertfordshire (SWH) area covers the administrative areas of Dacorum Borough Council, Hertsmere Borough Council, St Albans City and District Council, Three Rivers Borough Council and Watford Borough Council.
- 2.2 This geography is based on the agreed approach that the five LPA area constitutes a single South West Hertfordshire Housing Market Area (HMA) and Functional Economic Market Area (FEMA). This is set out in the MOU and on Map 1 below.

<u>South West Hertfordshire Housing Market Area and Functional Economic Market Area</u>

- 2.3 Evidence for the definition of the SW Herts HMA and FEMA is set out primarily in the following studies:
 - SWH Strategic Housing Market Assessment (SHMA) 2016;
 - Draft SWH SHMA Update / Housing Needs Assessment (HNA) 2018/19;
 - SWH Economy Study 2016; and
 - Draft SHW Economy Study Update 2018/19.

¹ Paragraph: 003 Reference ID: 61-003-20180913



3.0 STATEMENT OF COMMON GROUND SIGNATORIES

- 3.1 The principal signatories to this SoCG are:
 - Dacorum Borough Council (as LPA);
 - Hertsmere Borough Council (as LPA);
 - St Albans City and District Council (as LPA);
 - Three Rivers Borough Council (as LPA);
 - Watford Borough Council (as LPA); and
 - Hertfordshire County Council (as highways and education authority)
- 3.2 Additional signatories may be party to future versions of SoCG.

4.0 KEY STRATEGIC MATTERS

- 4.1 The Joint Strategic Plan (JSP) will provide the strategic context for the statutory development plan portfolio across South West Herts and will be prepared jointly by all of the partner LPAs and Hertfordshire County Council. Its scope will be focused on the following strategic policy matters that are common across all five local planning areas:
 - 1: A Spatial Strategy for South West Herts including any Strategic Areas of Opportunity;
 - 2: Strategic housing need across South West Herts, Local Plan requirements and provision;
 - 3: Strategic employment need across South West Herts, Local Plan requirements and provision, including any priorities and spatial implications of the emerging Local Industrial Strategy
 - 4: Strategic infrastructure need across South West Herts, Local Plan requirements and provision; and
 - 5: Strategic approach to Green Belt, areas of Outstanding Natural Beauty (AONB) and blue and green infrastructure across South West Herts.

5.0 GOVERNANCE

- 5.1 The preparation of the Joint Spatial Plan and associated Delivery Strategy will be steered under the governance arrangements of a Joint Member and Officer Board (JMOB). Formal decisions on the JSP at key stages (to be set out in individual Local Development Schemes) will be taken by individual Local Planning Authorities on the advice and recommendations of JMOB. The JMOB will comprise the Leader and the Chief Executive (or equivalent) from each of the District/Borough authorities and the Portfolio Holder and Lead Planning Officer from Hertfordshire County Council.
- 5.2 A Strategic Planning Members Group (SPMG) will be accountable for the overall project management of the JSP, supported by a Strategic Planning Officers Group (SPOG). The SPMG will comprise political representatives from each of the partners (to be appointed by individual authorities) with appropriate authority to make key decisions on progress with the SoCG and JSP. The SPOG will comprise the Heads of Service (or equivalent) from each of the partner authorities, and the lead officer for strategic planning.
- 5.3 The preparation of the SoCG is a live process and will reflect the development of both the respective district's local plans and the JSP. It will therefore be reviewed at key stages in the JSP's preparation as well as at key stages for the individual local plans.

JSP Timeline

5.3 Key milestones for preparing the JSP are set out below.

July 2019: All SW Herts LPAs and Hertfordshire County Council

endorse the first stage Statement of Common Ground

All SW Herts LPAs update their Local Development Schemes (LDS) and agree to update their Statement of Community Involvement (SCI) to reflect the JSP and

associated timeline

February 2020: The Draft 'Issues and Options' JSP with spatial strategy

options is published for Regulation 18 Consultation, in line

with the SCI and agreed JSP timetable.

October 2020: The Draft 'Preferred Options' JSP with preferred spatial

option is published for consultation

September 2021: Final draft version of JSP is published for Regulation 19

Consultation

January 2022: JSP submitted for Examination

Winter 2022: JSP adopted by all SW Herts LPAs

6.0 MANAGING NEED

6.1 The JSP will be founded on a robust and proportionate evidence base prepared for South West Herts as a whole, to give a clear understanding of housing and economic needs, infrastructure capacity constraints and opportunities and environmental constraints and characteristics.

6.2 All of the SW Herts partners support the following approach as set out in the PPG¹:

"Strategic policy-making authorities should explore all available options for addressing strategic matters within their own planning area, unless they can demonstrate to do so would contradict policies set out in the National Planning Policy Framework."

Strategic Housing Need, Plan Requirements and Provision

- 6.3 The JSP will set out the total identified housing requirement for South West Herts and the apportionment for each Local Authority area.
- 6.4 The calculation of housing need figures will be based upon the Government's finalised methodology for calculating local housing need 2018/19.

¹ Planning Practice Guidance: Paragraph: 014 Reference ID: 61-014-20180913

6.5 The most recent and relevant figures as set by the Government's consultation proposals within the 'Technical consultation on updates to national planning policy and guidance method' 26 October 2018 are detailed below:

Dacorum	1,035 dpa
Hertsmere	714 dpa
St Albans	902 dpa
Three Rivers	615 dpa
Watford	798 dpa
SWHG Total	4,164 dpa

6.6 In accordance with the PPG, the distribution of housing need will be determined on the principle that each LPA will seek to make provision to meet their own local housing need in the first instance (refer table above). This is unless the evidence prepared to support the JSP suggests that by doing so would contradict policies set out in the NPPF, and is therefore not possible. Such evidence and reasoning will need to be agreed through the JSP governance process and then embodied in Local Plans and subsequently the JSP. If such reasons are identified (and evidenced) the unmet housing need may need to be distributed within South West Herts or elsewhere.

Strategic Employment Need, Plan Requirements and Provision

- 6.7 The JSP will set out the total identified employment requirement for South West Herts and the apportionment for each Local Authority area.
- 6.8 The evidence to support the JSP will build on the existing economic evidence base, as well as the emerging Local Industrial Strategy, to assess the strategic suitability of all existing employment sites, along with any other areas, including any Strategic Areas of Opportunity, to assess and strategically plan for the future employment needs of SW Herts.
- 6.9 The distribution of employment provision will be determined on the principle that each LPA will seek to make to meet their own employment need in the first instance. This is unless the evidence prepared to support the JSP suggests that by doing so would contradict policies set out in the NPPF, and is therefore not possible. Such evidence and reasoning will need to be agreed through the JSP governance process and then embodied in Local Plans and subsequently the JSP. If such reasons are identified (and evidenced) the unmet employment need may need to be distributed within South West Herts or elsewhere.

Strategic Infrastructure Need and Provision

- 6.10 Strategic infrastructure priorities across SW Herts will be one of the key determinants of the agreed spatial strategy and the locations of the emerging Strategic Areas of Opportunity. This approach will be based on the following guiding principles as set out in Hertfordshire's Local Transport Plan 2018 2031:
 - Integration of land use and transport planning;

- Application and adoption of technology;
- · Cost effective delivery and maintenance; and
- Modal shift and encouraging active travel
- 6.11 As with housing and employment needs, the evidence to support the JSP will build on the existing infrastructure evidence base and will assess the strategic suitability of any existing and proposed infrastructure corridors, along with any strategic areas of opportunity, to assess and strategically plan for the future infrastructure needs of SW Herts. Working with the Hertfordshire Infrastructure and Planning Partnership (HIPP), this work will also assist in identifying and supporting any SW Herts strategic infrastructure funding opportunities

Strategic approach to Green Belt, Areas of Outstanding Natural Beauty and Green and Blue Infrastructure

- 6.12 Green Belt (Metropolitan Green Belt) and landscape (Chilterns Area of Outstanding Natural Beauty) policy constraints apply to the very large majority of the SW Herts area.
- 6.13 The evidence to support the JSP will assess the existing Green Belt across SW Herts, along with any Strategic Areas of Opportunity, to assess and strategically plan for the future Green Belt requirements of SW Herts.

7.0 OTHER STRATEGIC MATTERS

7.1 It is intended that the emerging JSP will provide the 'effective strategic planning mechanism' to ensure compliance with the requirements of the Duty to Cooperate, with the existing joint work, evidence base and shared governance demonstrating that cooperation is proactive, positive and ongoing.

Relationship of the JSP to Local Plans

7.2 While the JSP will be a jointly prepared and adopted strategic planning framework, each of the partner LPA's will maintain responsibility for preparing its own Local Plan to guide more detailed planning decisions at a local level.

Other Strategic Matters

- 7.2 The LPA partners have agreed that all Local Plans will be aligned by use of a common Local Plan period end date of 2036. The plan period for the JSP will have an end date of 2050.
- 7.3 The LPA partners have agreed that all Local Plans, where adopted before the JSP is adopted, will be reviewed at the earliest practicable time in order to achieve conformity with the JSP.
- 7.4 Functional housing and economic relationships exist beyond the HMA / FEMA. Strategic issues in relation to these areas are to be addressed as follows:

Greater London

- 7.5 Liaison and cooperation with The Greater London Authority, Transport for London, as well as any adjoining North London authorities will be undertaken directly by the SW Herts authorities themselves.
- 7.6 Based on this process, it is understood that, for the foreseeable future, Greater London is planning to meet its own development needs and to maintain the Metropolitan Green Belt within its area (emerging London Plan 2018).
- 7.7 There is therefore no need for a further / formal arrangement, or SoCG/MOU on strategic matters at this stage.
 - Central Bedfordshire Council, South Bucks / Wycombe Councils and Buckinghamshire County Council, Welwyn & Hatfield District
- 7.8 Individual MoU's will be sought with these LPAs (to be negotiated) as appropriate.
- 7.9 This will be approached on the basis that:
 - the defined SWH area is accepted by the adjoining LPAs as an appropriate HMA / FEMA; and
 - there is currently no intention, or reasonable prospect, of transferring
 development requirements and provision between the SWH area and
 other adjoining functional areas, however defined. However, this is
 subject to further testing as part of the evidence that will support the JSP.
 Should this evidence conclude that some or the SW Herts development
 needs will need to be met from outside SW Herts, and should this
 position be supported by the partner LPA's, this position may need to be
 revisited.
- 7.10 There are no other Statements of Common Ground covering the same area.
- 7.11 There are no other strategic matters to be addressed.

8.0 STATUS

8.1 This SoCG cannot override the statutory duties and powers of the parties and is not enforceable by law. However, the parties agree to the principles set out in this SoCG.

Signed by

Local Authority	Planning Policy Lead	Date
Hertsmere Borough Council		
St Albans District Council		
Three Rivers District Council		
Watford Borough Council		

Dacorum Borough Council	
Hertfordshire County Council	

APPENDIX 3

PPG Update 13.9.18

What is a statement of common [ground] expected to contain?

It is expected to contain the following:

- a. a short written description and map showing the location and administrative areas covered by the statement, and a brief justification for these area(s);
- b. the key strategic matters being addressed by the statement, for example meeting the housing need for the area, air quality etc.;
- c. the plan-making authorities responsible for joint working detailed in the statement, and list of any additional signatories (including cross-referencing the matters to which each is a signatory);
- d. governance arrangements for the cooperation process, including how the statement will be maintained and kept up to date;
- e. if applicable, the housing requirements in any adopted and (if known) emerging strategic policies relevant to housing within the area covered by the statement;
- f. distribution of needs in the area as agreed through the plan-making process, or the process for agreeing the distribution of need (including unmet need) across the area;
- g. a record of where agreements have (or have not) been reached on key strategic matters, including the process for reaching agreements on these; and

h. any additional strategic matters to be addressed by the statement which have not already been addressed, including a brief description how the statement relates to any other statement of common ground covering all or part of the same area.

The level of cooperation detailed in the statement is expected to be proportionate to the matters being addressed. The statement is expected to be concise and is not intended to document every occasion that strategic policy-making authorities meet, consult with each other, or for example, contact prescribed bodies under the duty to cooperate. The statement is a means of detailing key information, providing clear signposting or links to available evidence on authorities' websites.

Paragraph: 003 Reference ID: 61-003-20180913

Revision date: 13 09 2018

What information will a statement of common ground be expected to contain about the distribution of identified development needs?

When authorities are in a position to detail the distribution of identified needs in the defined area, the statement will be expected to set out information on:

- a. the capacity within the strategic policy-making authority area(s) covered by the statement to meet their own identified needs;
- b. the extent of any unmet need within the strategic policy-making authority area(s); and
- c. agreements (or disagreements) between strategic policy-making authorities about the extent to which these unmet needs are capable of being redistributed within the wider area covered by the statement.

Paragraph: 004 Reference ID: 61-004-20180913

Revision date: 13 09 2018

When is it appropriate for plan-making authorities to prepare more than one statement of common ground?

Authorities are expected, wherever possible, to detail cooperation in a single statement. They may feel it is appropriate to produce more than one statement if they feel this would be the clearest and most expedient way to evidence joint working. This will depend on the matters being addressed and authorities and bodies cooperating with each other. For example, multiple statements may be appropriate where authorities work in different groupings to address certain strategic matters.

Paragraph: 005 Reference ID: 61-005-20180913

Revision date: 13 09 2018

What are the strategic matters on which cooperation is required?

Paragraph 20 of the National Planning Policy Framework sets out the matters that the strategic policies should make provision for, this is not an exhaustive list and authorities will need to adapt this to meet their specific needs. For local planning authorities this is linked to matters set out in sections 33A(4) and 19(1B) to 19(1E) of the Planning and Compulsory Purchase Act 2004.

Paragraph: 006 Reference ID: 61-006-20180913

Revision date: 13 09 2018

What activities are expected to be documented in a statement of common ground?

Strategic policy-making authorities are expected to document the activities undertaken when in the process of addressing strategic cross-boundary matters whilst cooperating. These will include (but are not limited to):

- working together at the outset of plan-making to identify cross-boundary matters which will need addressing;
- producing or commissioning joint research and evidence to address crossboundary matters;

- assessing impacts of emerging policies; and
- preparing joint, or agreeing, strategic policies affecting more than one authority area to ensure development is coordinated, (such as the distribution of unmet needs or policies relating to county matters).

These activities will need to be tailored to address local circumstances.

Paragraph: 007 Reference ID: 61-007-20180913

Revision date: 13 09 2018

How can effective cooperation address strategic infrastructure needs?

Effective cooperation enables strategic policy-making authorities and infrastructure providers to establish whether additional strategic cross-boundary infrastructure is required. The statement is evidence that the strategic policy-making authorities have sought agreement with the relevant bodies. It can also inform the Community Infrastructure Levy, and can form part of the evidence base for the Infrastructure Funding Statement, especially when forecasting contributions required for future planned development.

Authorities which agree to take additional housing from other areas may in turn require investment in infrastructure provision to support this. Where effective cross-boundary working can be demonstrated in the statement of common ground, this could be used as evidence when trying to secure grants for infrastructure where effective joint working forms part of the assessment criteria.

Paragraph: 008 Reference ID: 61-008-20180913

Revision date: 13 09 2018

Which geographical area does a statement of common ground need to cover?

The statement will need to cover the area which strategic policy-making authorities and public bodies cooperate during plan-making. This will depend on:

- the strategic matters being planned for, informed by a <u>review of the matters</u>
 <u>affecting the area</u> and <u>early engagement</u> with neighbouring authorities,
 communities and other key stakeholders; and
- the most appropriate functional geographical area to gather evidence and develop policies to address these matters, based on demonstrable crossboundary relationships.

For example housing market and travel to work areas, river catchments, or landscape areas may be a more appropriate basis on which to plan than individual local planning authority, county, or combined authority areas. Cooperation between these different tiers (counties, districts and combined authority areas) may be needed. Authorities may well work in different groupings to address different strategic matters. Authorities should be pragmatic in determining the areas.

Paragraph: 009 Reference ID: 61-009-20180913

Revision date: 13 09 2018

When should the statement of common ground be prepared, published an updated?

Statements should be prepared and then maintained on an on-going basis throughout the plan making process. As a minimum, a statement should be published when the area it covers and the governance arrangements for the cooperation process have been defined, and substantive matters to be addressed are determined. If all the information required is not available (such as details of agreements on strategic matters) authorities can use the statements to identify the outstanding matters which need to be addressed, the process for reaching agreements on these and (if possible) indicate when the statement is likely to be updated.

Authorities should have made a statement of common ground available on their website by the time they publish their draft plan, in order to provide communities and other stakeholders with a transparent picture of how they have collaborated. Authorities may consider using independent bodies as arbiters or facilitators to aid discussions such as county councils in two-tier areas, or Mayors in combined authority areas.

Once published, authorities responsible for the statement should ensure that it reflects the most up to date position in terms of joint working across the area. Updates should occur when either agreements are reached, or a decision is taken to update strategic policies in the area covered by the statement.

Paragraph: 012 Reference ID: 61-012-20180913

Revision date: 13 09 2018

How is the statement of common ground expected to be published?

The statement is expected to be published on the websites of all the authorities responsible for its production, and should comply with any template or data standards produced by or on behalf of the government.

Paragraph: 013 Reference ID: 61-013-20180913

Revision date: 13 09 2018

Are strategic policy-making authorities required to reach agreement on strategic matters, and what should an authority do if they are unable to secure these agreements?

Strategic policy-making authorities should explore all available options for addressing strategic matters within their own planning area, unless they can demonstrate to do so would contradict policies set out in the National Planning Policy Framework. If there they are unable to do so they should make every effort to secure the necessary cooperation on strategic cross boundary matters before they submit their plans for examination. Authorities are not obliged to accept needs from other areas where it can be demonstrated it would have an adverse impact when assessed against policies in the National Planning Policy Framework.

Inspectors will expect to see that strategic policy making authorities have addressed key strategic matters through effective joint working, and not deferred them to subsequent plan updates or are not relying on the inspector to direct them. Where a strategic policy-making authority claims it has reasonably done all that it can to deal with matters but has been unable to secure the cooperation necessary, for example if another authority will not cooperate, or agreements cannot be reached, this should not prevent the authority from submitting a plan for examination. However, the authority will need to submit comprehensive and robust evidence of the efforts it has made to cooperate and any outcomes achieved; this will be thoroughly tested at the plan examination.

Paragraph: 014 Reference ID: 61-014-20180913

Revision date: 13 09 2018

Who are additional signatories to the statement of common ground?

Additional signatories will be those bodies who have a role in the matters covered in a statement of common ground, and with whom an authority needs to cooperate in order to plan for these matters. These may include: other relevant public bodies (such as: Local Enterprise Partnerships, Local Nature Partnerships, and the Marine Management Organisation in coastal areas); other authorities (such as county councils, combined authorities without plan-making powers, and strategic policy-making authorities outside of the area covered by the statement); infrastructure providers; or any other non-government organisations (such as advisory bodies) the authority cooperates with to address strategic matters through the plan-making process. This is not an exhaustive list.

In the case of local planning authorities and county councils, prescribed bodies under the duty to cooperate can be treated as additional signatories. Engagement between authorities and prescribed bodies which does not involve agreements on strategic matters can be detailed in Authority Monitoring Reports.

Paragraph: 015 Reference ID: 61-015-20180913

Revision date: 13 09 2018

Duty to cooperate

How is the duty to cooperate different from the statement of common ground?

The statement of common ground is the means by which strategic policy-making authorities can demonstrate that a plan is based on effective cooperation and that they have sought to produce a strategy based on agreements with other authorities.

The duty to cooperate was introduced by the <u>Localism Act 2011</u>, and is set out in <u>section 33A of the Planning and Compulsory Purchase Act 2004</u>. It places a legal duty on local planning authorities and county councils in England, and prescribed public bodies to engage constructively, actively and on an ongoing basis to maximise the effectiveness of local plan and marine plan preparation in the context of strategic cross boundary matters.

Paragraph: 021 Reference ID: 61-021-20180913

Revision date: 13 09 2018

NPPF 2021

Strategic policies

- 20. Strategic policies should set out an overall strategy for the pattern, scale and quality of development, and make sufficient provision for:
- a) housing (including affordable housing), employment, retail, leisure and other commercial development;
- b) infrastructure for transport, telecommunications, security, waste management, water supply, wastewater, flood risk and coastal change management, and the provision of minerals and energy (including heat);
- c) community facilities (such as health, education and cultural infrastructure); and
- d) conservation and enhancement of the natural, built and historic environment, including landscapes and green infrastructure, and planning measures to address climate change mitigation and adaptation.

Examining plans

35. Local plans and spatial development strategies are examined to assess whether they have been prepared in accordance with legal and procedural requirements, and whether they are sound. Plans are 'sound' if they are:

. . .

- c) **Effective** deliverable over the plan period, and based on effective joint working on cross-boundary strategic matters that have been dealt with rather than deferred, as evidenced by the statement of common ground;
- 137. Before concluding that exceptional circumstances exist to justify changes to Green Belt boundaries, the strategic policy-making authority should be able to demonstrate that it has examined fully all other reasonable options for meeting its identified need for development. This will be assessed through the examination of its strategic policies, which will take into account the preceding paragraph, and whether the strategy:

...

c) has been informed by discussions with neighbouring authorities about whether they could accommodate some of the identified need for development, as demonstrated through the statement of common ground.

APPENDIX 4

South West Hertfordshire Joint Strategic Plan – Governance Structure

February 2021 Refresh

1.0 Introduction

- 1.2 This governance structure is intended to ensure a joint and cohesive approach to the development of the South West Hertfordshire Joint Strategic Plan (JSP) across the partnership Councils. The structure is designed to cover the period of the JSP planmaking process, but will be regularly reviewed as the programme progresses through this continuum, to enable adaptation at key stages of the process.
- 1.3 It is intended that the governance structure will complement, not supersede, decision making structures operated by the councils individually or jointly.
- 1.4 The Governance structure for the JSP is contained in the structure chart in **Figure 1** including the Member and Officer Groups, roles and membership. This structure also includes the relationship between the JSP governance and the Hertfordshire Growth Board.

Hertfordshire Growth Board (HGB)

1.5 The Hertfordshire Growth Board will have no statutory or approvals role in the preparation of the JSP. However, it will be important that the HGB is kept up to date on the progress of the JSP as the JSP and Local Plans are key instruments in the delivery of the aspirations of the Growth Board and its membership. Briefing of the HGB will be undertaken by the Chair of the SPMG, working with the JSP Director where appropriate.

Strategic Planning Members Group (SPMG)

1.6 The Strategic Planning Members Group (SPMG) will set the direction for the JSP, scrutinise the plan preparation, act as advocates for the JSP within their respective authorities and agree to recommend approval of the JSP for formal consultation, submission for examination and later adoption to their respective Councils. The SPMG will be supported by the Steering Group/Director (SG) in delivering these functions. Political membership of the SPMG will continue to be either Leader or Portfolio Holder (as appropriate for each Council). It will be important that the political representatives of this group have the authority to make key decisions in relation to the preparation of the JSP. The SPMG will also work with the Steering Group (SG) to review the evidence and the draft plan, provide feedback to their respective authorities on any JSP related issues and to the SPOG. The SMPG will be tasked to approve the overall budget and sign off annual accounts. The SPMG will continue to meet quarterly

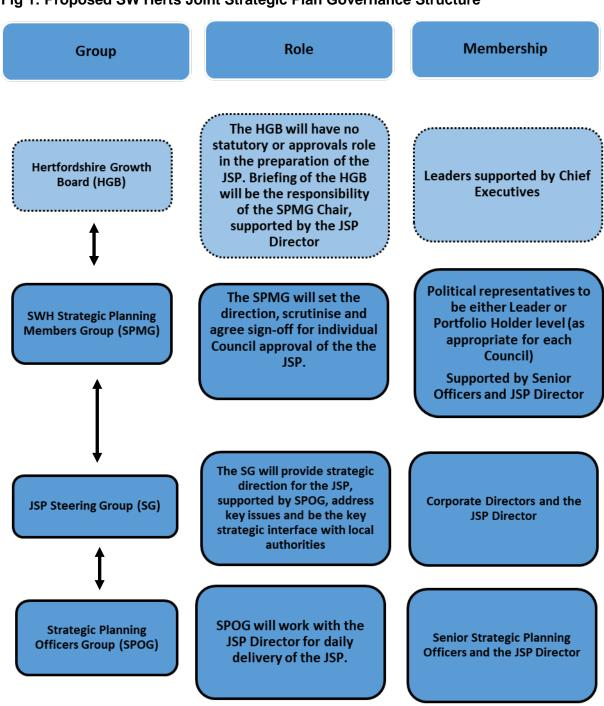
JSP Steering Group (SG)

- 1.7 The Steering Group will define the scope of the JSP programme, take a strategic view of relevant cross-boundary issues and provide strategic direction and scrutinise the JSP Director and SPOG as they take forward the agreed projects and work programmes. It will be responsible for commissioning papers and reports to be considered by the Strategic Planning Members Group (SPMG), considering recommendations from the SPMG and making recommendations to the SPMG. The core membership of the Steering Group will be focussed on the corporate director level from the main partner authorities, with a lead Chief Officer from within the districts.
- 1.8 To enable the Steering Group to function appropriately to meet the challenges of this programme, briefings will be arranged by the JSP Director for the Steering Group members in advance of the formal meetings the purpose of these briefings will be to explore in more detail the agenda items on the forthcoming meeting agenda with relevant advisors.
- 1.9 The Steering Group will meet every eight weeks.

Strategic Planning Officers Group (SPOG)

- 1.10 The Strategic Planning Officers Group (SPOG) will work with the SW Herts Joint Strategic Plan (JSP) Director to produce the JSP and associated Delivery Plan. Comprising a lead officer for strategic planning from each of the partner local authorities, this group will deliver the projects, share approaches and learning across the various projects, A key responsibility for the SPOG in conjunction with the Project Director will be developing a project plan, budget and risk register for the JSP, in order that there is a clear route map and opportunities to review progress through the planning process. Meetings will initially take place monthly, with the frequency increasing to weekly to service key milestones, to develop approaches for the JSP, review the work undertaken and ensure that the project is being delivered in accordance with the agreed delivery timescales.
- 1.11 As required, officers from other council departments such as communications officers and external advisers will occasionally be asked to attend meetings of SPMG and/or SPOG to provide specialist advice on plan related and plan delivery matters. Task and finish' groups will be used to develop specific policy areas, to be identified by the SPMG.
- 1.12 The figure below illustrates the governance structure and relationship between the groups. Membership & terms of reference for the groups are set out in the following sections.

Fig 1: Proposed SW Herts Joint Strategic Plan Governance Structure



2 Terms of Reference and Membership of the Groups

2.1 Strategic Planning Members Group (SPMG)

Key purpose:

The SPMG will be a Member led cross-authority group that will provide overall direction for the JSP while scrutinising the work of the SPOG. This executive group will represent and make key decisions on behalf of the primary partner organisations in accordance with organisational constitutions, which will effectively enable the programme to move forward. The SPMG will act as advocates for the JSP within their respective authorities, agree to recommend approval of the SW Herts Joint Strategic Plan for consultation, submission for examination and later adoption to their respective Councils. This group is the ultimate level of governance and high level risks and issues should be escalated here for appropriate resolution if mitigation is not possible at the SPOG level. The political members of the group will liaise closely with the Leaders of the partner Councils

The SPMG will be chaired by a Leader from one of the partner authorities. That Leader will also responsible for briefing the HGB on the process of the JSP, assisted by the JSP Director.

Core membership:

- Leaders or Planning Portfolio Holders (as appropriate) at St Albans C&D Council,
 Hertsmere BC, Three Rivers DC, Watford BC, Dacorum BC and Hertfordshire CC
- JSP Director
- Steering Group members
- Other parties on an 'invitation only' basis

Terms of Reference:

- Meet at least every quarterly or as required.
- Provide a strategic direction to the JSP
- Agree to recommend approval of the SW Herts Joint Strategic Plan for submission for examination and later adoption to their respective Councils
- Inform and manage the SPOG led approach to the development of a robust JSP; to assist the statutory plan-making process.
- Review the evidence and the draft plan, provide feedback to their respective authorities and to the SPOG.
- Ensure the appropriate resources and working mechanisms are in place to deliver a co-ordinated cross-boundary JSP.
- Resolve any blockages and issues should they occur, if they cannot be resolved by SPOG
- Provide strategic direction on potential external funding opportunities

2.2 JSP Steering Group

Key purpose:

The Steering Group will provide strategic oversight of the JSP programme project, take a strategic view of relevant cross-boundary issues and provide strategic direction to the JSP Director and SPOG for taking forward the projects and work programmes related to them. It will be responsible for agreeing to the commissioning of papers and reports and making recommendations to the SPMG. The core membership of the Steering Group will be focussed on the corporate director level from the main partner authorities, and a lead officer from the Chief Executive group of SW Herts authorities.

To enable the Steering Group to function appropriately to meet the challenges of this programme, in person briefings will be arranged by the JSP Director for the Steering Group members in advance of the formal meetings – the purpose of these briefings will be to explore in more detail the agenda items on the forthcoming meeting agenda with relevant advisors.

Terms of Reference:

Decisions

- Agree the scope of the programme at relevant stages
- Monitor progress of the JSP programme
- Make recommendations to the SPMG in respect of delivery issues related to the JSP programme
- Resolve any blockages and issues should they occur, and hold to account the delivery of the programme of SPOG/full time members of staff
- Maintain a budget for the programme and keep it under review
- Maintain a risk register for the programme and keep it under review
- Ensure the appropriate resources and working mechanisms are in place to deliver a co-ordinated cross-boundary approach to the JSP
- Sign off on any joint consultancy commissions drafted to support the JSP
- Ensure an appropriate project governance structure and is in place to meet the challenges and needs of the programme
- Ensure that due diligence and appropriate decision making channels are exercised in relation to decisions required for delivery of the JSP
- Provide direction on external communications related to the programme

Administrative

- The Chairperson of the Steering Group will be appointed on a revolving twelve monthly basis
- The Steering Group will meet every eight weeks or more frequently if necessary.
- The agenda and supporting papers for each meeting will be circulated five working days prior to the meeting
- Prior to each Steering Group meeting (and if requested), the JSP Director will arrange an in person briefing for core Steering Group members and appropriate advisors in respect of agenda items if required
- It will approve and recommend what key decisions need to be made by the SPMG.

Core membership:

- Watford BC Group Head of Place Shaping
- Hertsmere Executive Director
- Dacorum Chief Executive
- Three Rivers Director of Community & Environmental Resources
- St Albans Head of Planning & Building Control
- HCC Director of Environment & Infrastructure
- Hertfordshire Growth Board Director
- Advisors on an 'invitation only' basis

2.3 Strategic Planning Officers Group (SPOG)

Key purpose:

The SPOG will support the full time staff and consultants to deliver the JSP, reflecting the approach to strategic cross-boundary strategic planning that has been agreed between the local authorities under a MoU. The purpose of this cross-authority group is to define and enable the delivery of all cross-boundary activity, overseeing programme progress from a strategic and operational perspective, including the formation of relevant Task and Finish groups. Key risks and issues will be escalated to this level in the first instance by the JSP Director. The Group will have delegated authority from the SPMG in respect of the programme's budgetary management. A key role of the group will be to ensure that all partners are providing appropriate input to the plan-making, investment and evidence gathering input needed to prepare the JSP.

The JSP Director, will chair this group.

Core membership:

- JSP Director
- St Albans C&D Council Spatial Planning Manager
- Hertsmere BC Planning Strategy Manager
- Three Rivers DC Head of Planning Policy and Projects
- Watford BC Head of Planning and Building Control
- Dacorum BC Assistant Director, Planning, Development and Regeneration
- Hertfordshire CC Head of Spatial Planning and Economy
- Other parties on an 'invitation only' basis

Terms of Reference:

- Meets every two to four weeks or more often as required to support key milestones
- Develop and review the programme plan for the JSP and sets up Task & Finish Groups as appropriate to undertake specific defined workstreams;
- manages and progresses development of an appropriate evidence base on a series
 of themes and topics to inform the plan-making process for the JSP Report on
 progress on implementation of the project plan to the SPMG
- Review evidence base for the Local Plan process and update as necessary
- Agree the scope of work needed, prepare and approve briefs for commissioning of consultants to prepare the evidence work that may be required to inform the JSP;
- Act as key interface group for consultants appointed to prepare evidence base, informing and monitoring progress of commissions.

- Prepare papers for consideration by the SPMG/SPOG as requested.
- Manage engagement and consultation with wider groups & interested parties in relation to the JSP
- Identify and progress potential funding opportunities to support delivery of the JSP