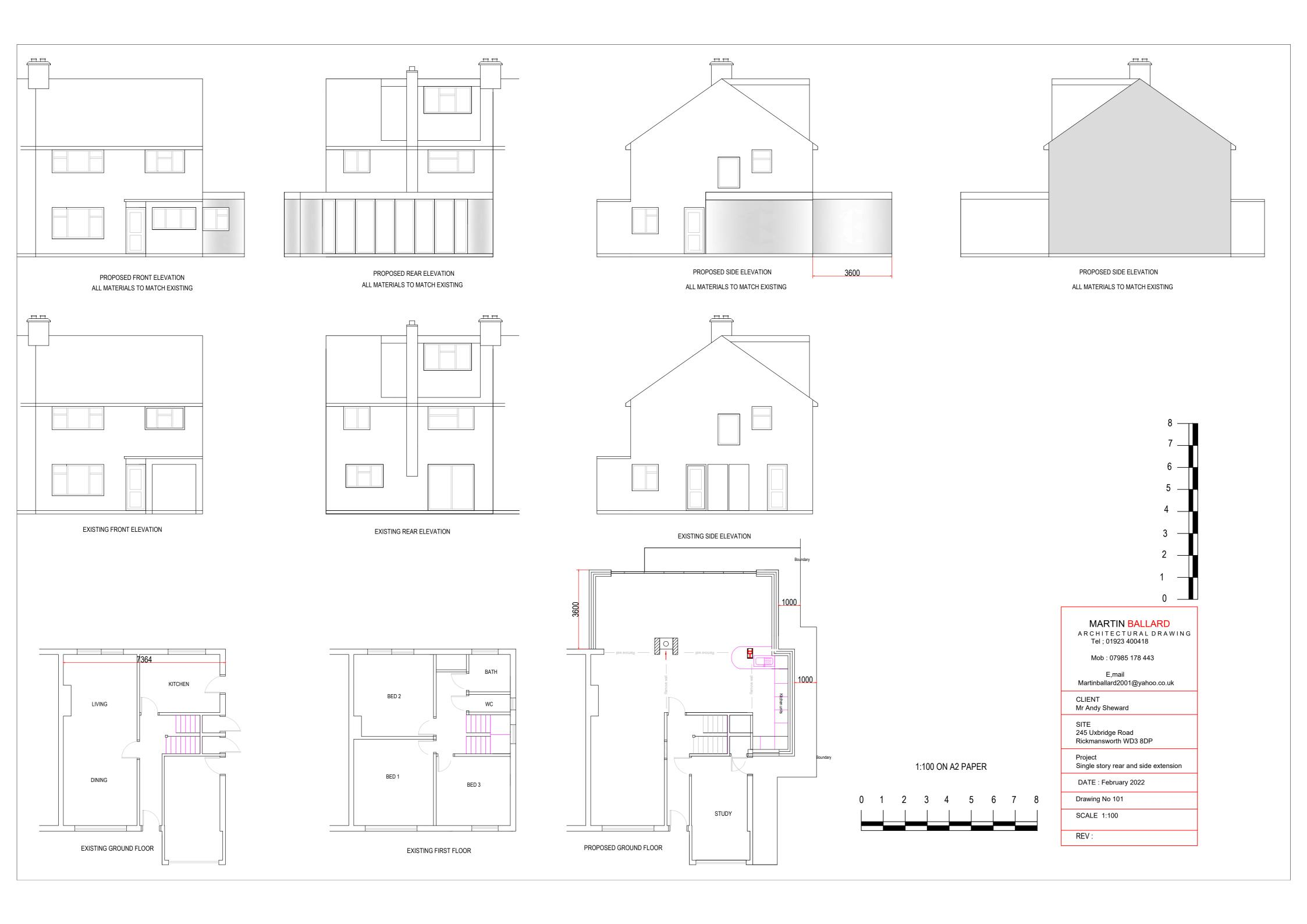


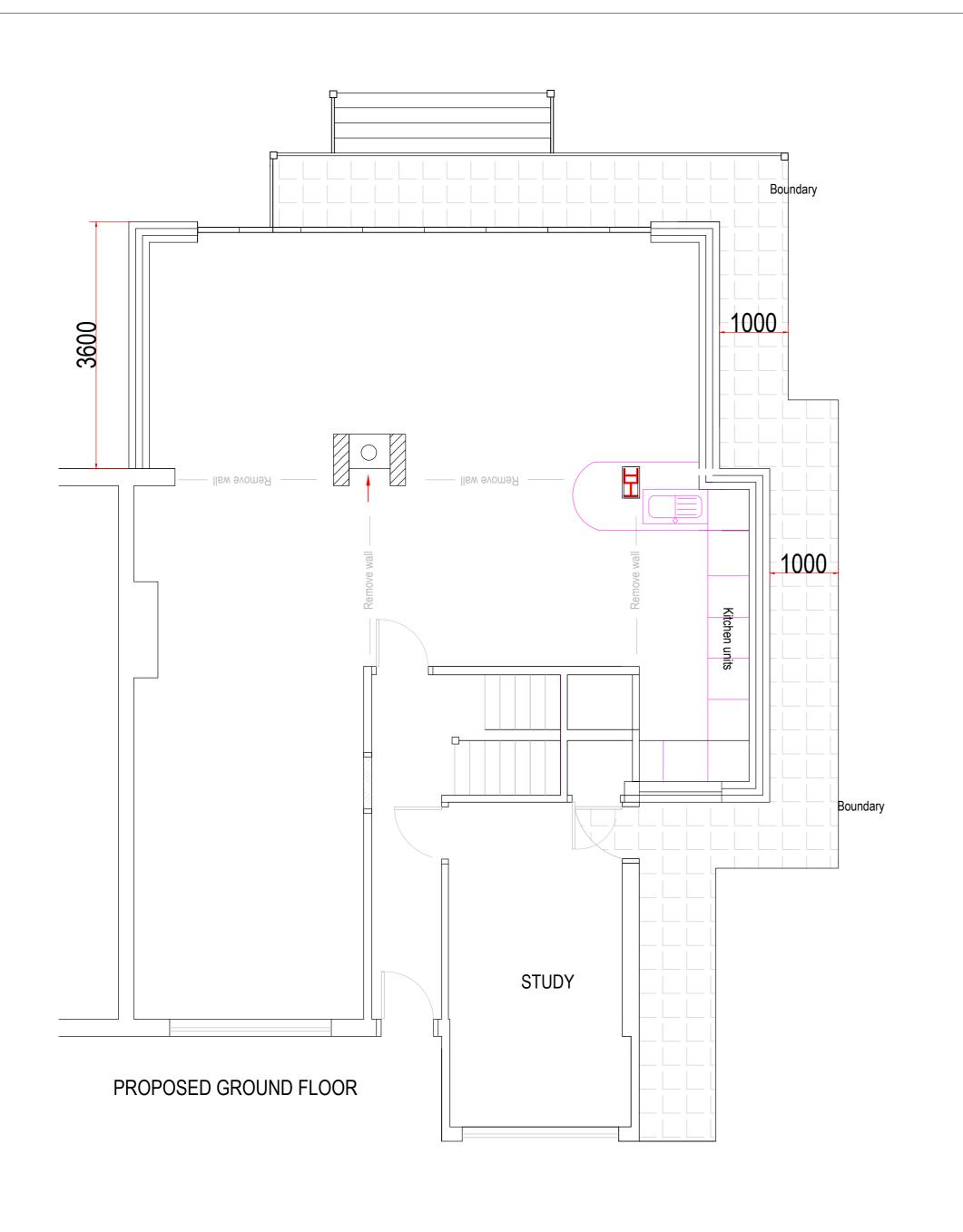
Produced 07 Feb 2022 from the Ordnance Survey MasterMap (Topography) Database and incorporating surveyed revision available at this date.

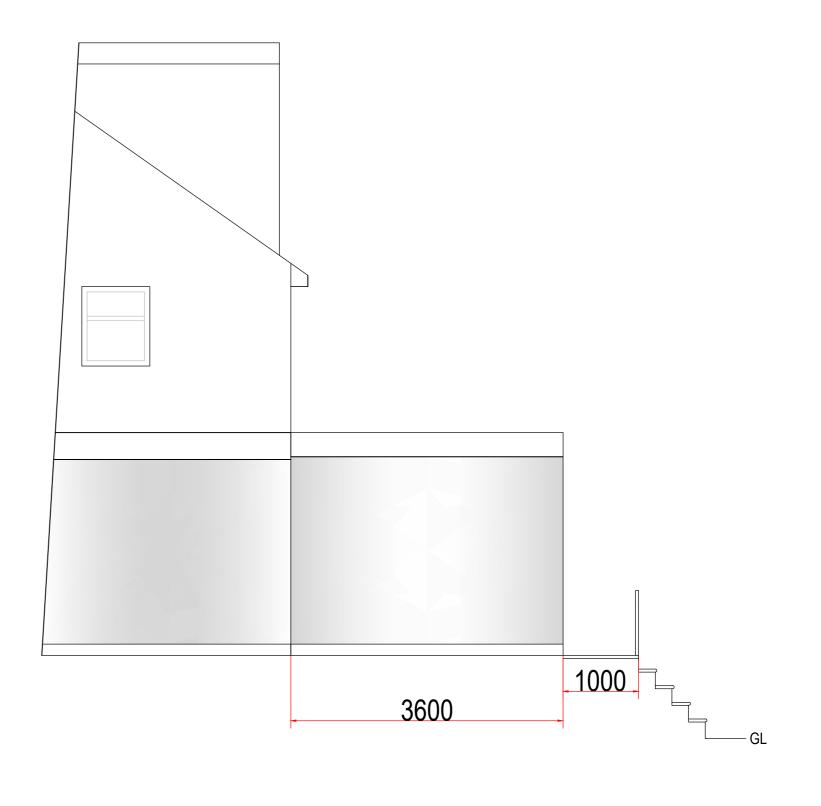
The representation of a road, track or path is no evidence of a right of way. The representation of features as lines is no evidence of a property boundary.



Supplied by: Latitude Mapping Ltd Licence: © Crown Copyright and database rights 2022 OS 100038864 Reference: OI1522125 Centre coordinates: 504723 193946







MARTIN BALLARD ARCHITECTURAL DRAWING Tel; 01923 400418

Mob: 07985 178 443

E,mail Martinballard2001@yahoo.co.uk

CLIENT Mr Andy Sheward

SITE 245 Uxbridge Road Rickmansworth, WD3 8DP

Project
Single story rear and side extension.

DATE: February 2022

Drawing No 300

SCALE 1:50