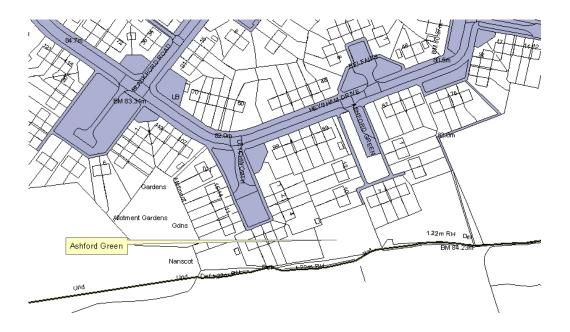
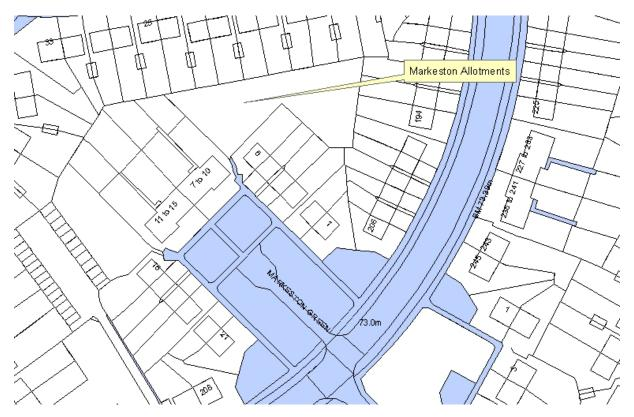
Appendix A

Map: Ashford Green



Map: Markeston Green



Map: Birstall Green



All maps reproduced from the Ordnance Survey map with the permission of the Controller of her Majesty's Stationary Office (c) Crown Copyright 2000 SLA 100018686

Appendix B

Photographs of Ashford Green






Photographs of Markeston Green



\\trdclgfs01\group share\committee & dmu\psc_resources\rs 2008\2008 11 13 agenda drafts\08 11 13 rs i - (05) birstal-ashfordallotments-appendices.doc.5 Photographs of Birstall Green





Appendix C

Form A – Relevance Test

Function/Service Being Assessed:

1. Populations served/affected:

 \checkmark Universal (service covering all residents)?

Targeted (service aimed at a section of the community –please indicate which)?

2. Is it relevant to the general duty? (see Q and A for definition of 'general duty')

Which of these three aspects does the function relate to (if any)?:

□ 1 – Eliminating Discrimination

✓ 2 – Promoting Equality of Opportunity

□ 3 – Promoting good relations

Is there any evidence or reason to believe that some groups could be differently affected?

√		Y	es
	Ν	10	

Which equality categories are affected?

	Race
	Age
	Sexual Orientation
√[Disability
	Gender
	Religion

3. What is the degree of relevance?

In your view, is the information you have on each category adequate to make a decision about relevance?

Yes (specify which categories)

 \checkmark No (specify which categories)

Are there any triggers for this review (for example is there any public concern that functions/services are being operated in a discriminatory manner?) If yes please indicate which:

🗌 Yes

√ 🗌 No

4. Conclusion

On the basis of the relevance test would you say that there is evidence that a medium or high detrimental impact is likely? (See below for definition)

	Yes
√[] No

Note: if a medium or high detrimental impact has been identified then a full impact assessment must be undertaken using Form B.

Completed forms should attached as an appendix to the relevant report and a copy sent to the Community Partnerships Unit in Corporate Development, Strategic Services.

Definition of Low, Medium or High detrimental impact.

For any one (or more) equality group the following evidence is found:

	Evidence may come from one or more of the following		
	sources:		
	Local service data		
	Data from a similar authority (including their EIA)		
	Customer feedback		
	Stakeholder feedback		
	National or regional research		
High Relevance	There evidence shows a clear disparity between different sections of the community in one or more of:		
	 levels of service access; 		
	 quality of service received; or 		
	outcomes of service.		
Medium Relevance	The evidence is unclear (or there is no evidence) if there is any disparity in terms of:		
	 levels of service access; 		
	 quality of service received; or 		
	outcomes of service.		
Low Relevance	The evidence shows clearly there is no disparity in terms of:		
	levels of service access;		
	 quality of service received; or 		
	outcomes of service.		

Appendix D

Results of the Allotment Consultation Exercise

Ashford Green Site

26 Letters sent out11 Replies received09 For reopening the allotments02 Against reopening

Concerns raised about:-The increased number of cars parked in the area should the site be reopened. The security of the site, boundary fencing and the possibility of children congregating at the site.

Birstall Green Site

38 Letters sent out25 Replies received14 For reopening the allotments10 Against reopening01 Undecided

Concerns raised about:-

The security of the site (would need a gate and boundary fencing). Protection of the trees on the site. Would prefer the area to remain overgrown as it ensures privacy, deters children and

reduces crime.

By reopening it would increase the number of cars parked in the area

Cost of clearing the site.

Concerned at the possibility of petrol being stored and access to the Fire Service in an emergency.

Would become and area for drinking and drug taking.

Would be better used as a children's play area.