

Existing Ground Floor Plan

These plans have been produced to a recognized scale and a standard paper size, both shown in the title block. If you have received this drawing as a pdf or similar file type, please check when printing that you have an accurately sized drawing using the scale bar provided.



1/1250 Bar Scale

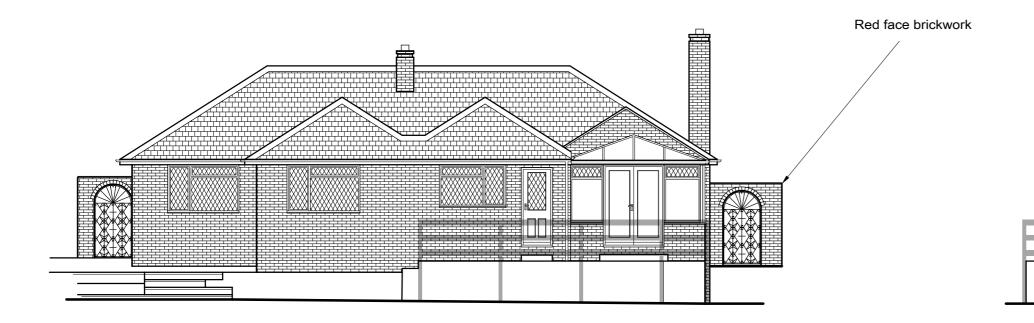


Location Plan Crown Copyright, All rights reserved, Licence No ES100004406 Scale 1/1250

B, Info added Revisons ; A, Location pl	Jul 19 an Jun 19
^{Site} 27 Bishops Avenue, Northwood,	
HA6 3DD.	
Ms D Khurana	
Existing Plan	
Scale 1/50	Drawing Number
Date 03/06/19	3852/ 1B
Drawn by JAS Size A1	
F.J. Thompson & Co	
Old Kings Arms 30 Church StreetTel 01923 720277RickmansworthFax 01923 772910Hertfordshire email; surveys@fjthompson.co.ukWD3 1DJ	



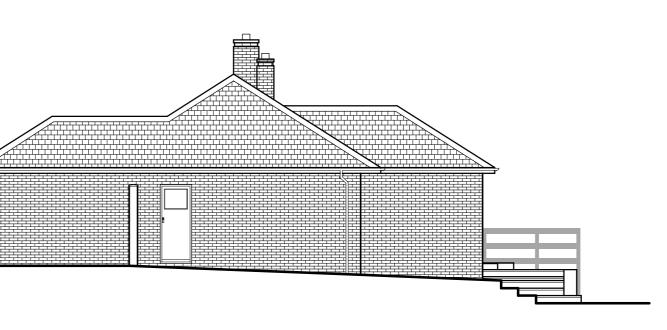
Existing Front Elevation



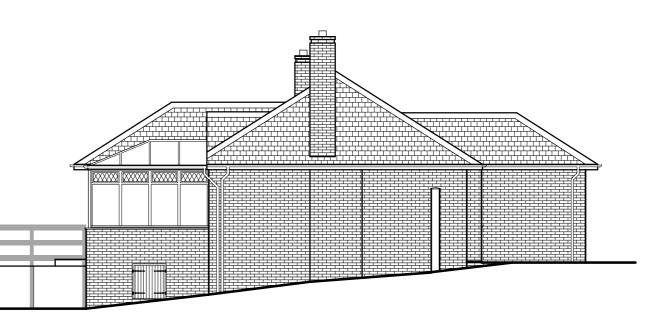
Existing Rear Elevation

These plans have been produced to a recognized scale and a standard paper size, both shown in the title block. If you have received this drawing as a pdf or similar file type, please check when printing that you have an accurately sized drawing using the scale bar provided.

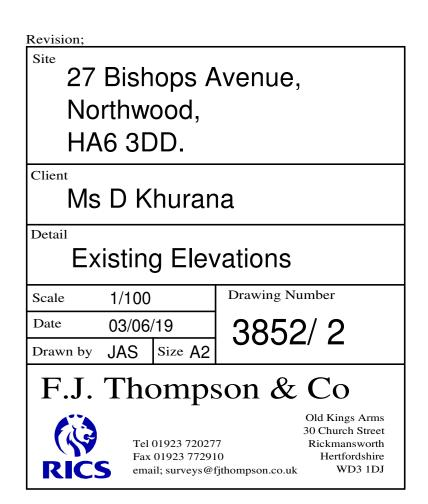
1/100 Bar Scale

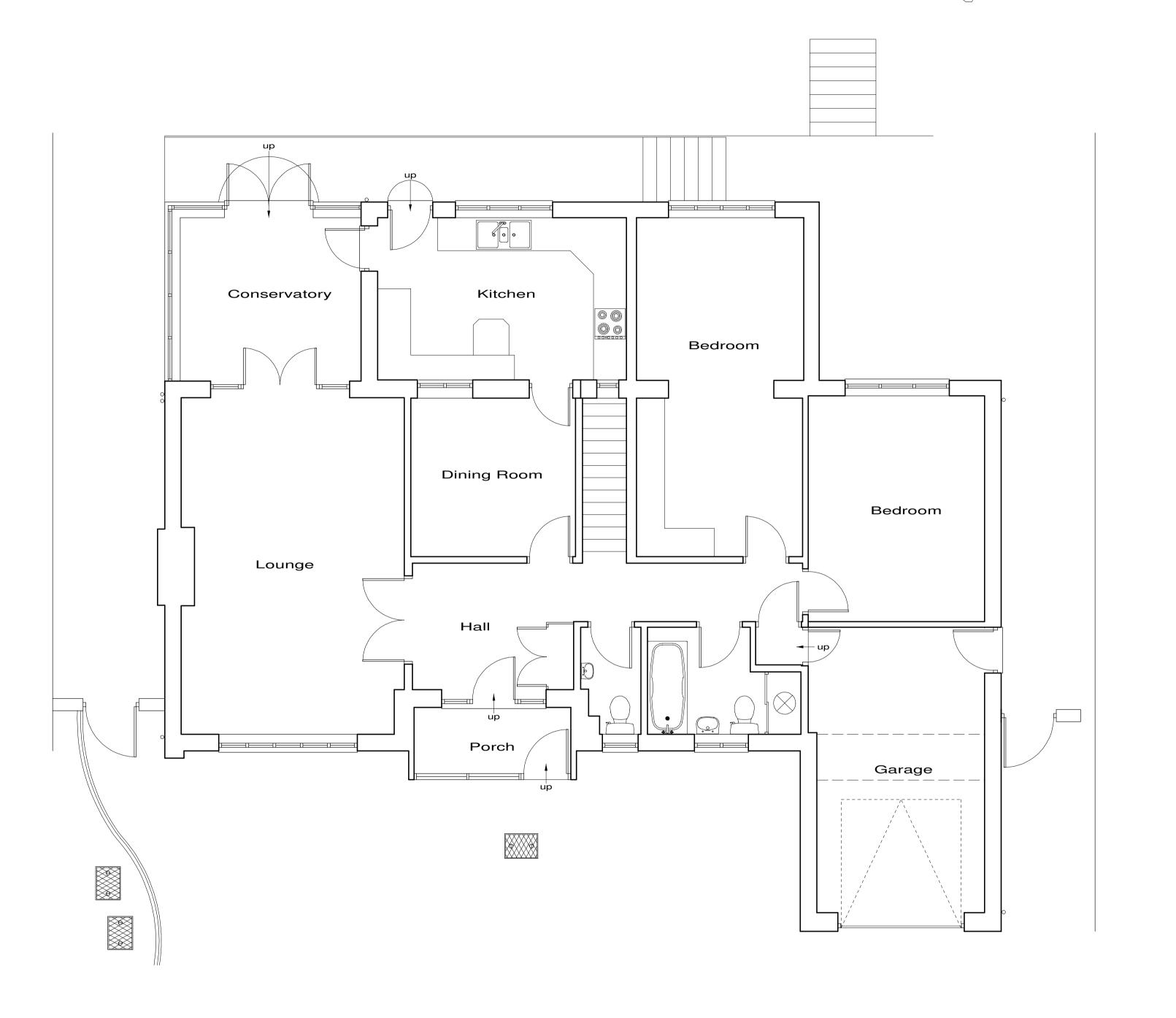


Existing Right Side Elevation



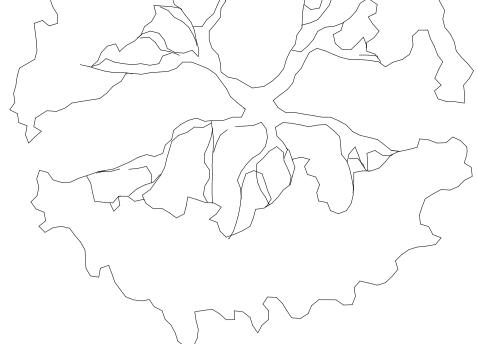
Existing Left Side Elevation

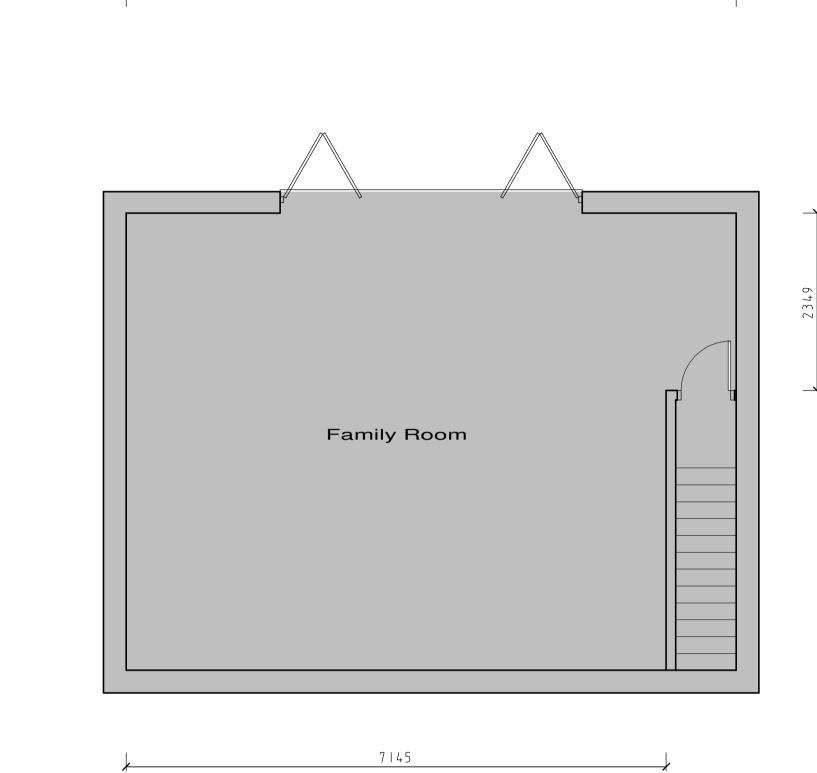




Proposed Ground Floor Plan

These plans have been produced to a recognized scale and a standard paper size, both shown in the title block. If you have received this drawing as a pdf or similar file type, please check when printing that you have an accurately sized drawing using the scale bar provided.



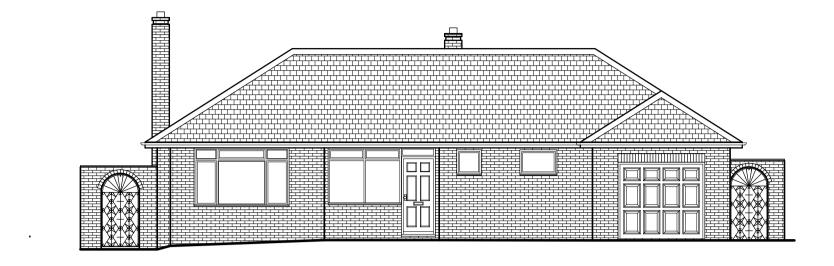


8070

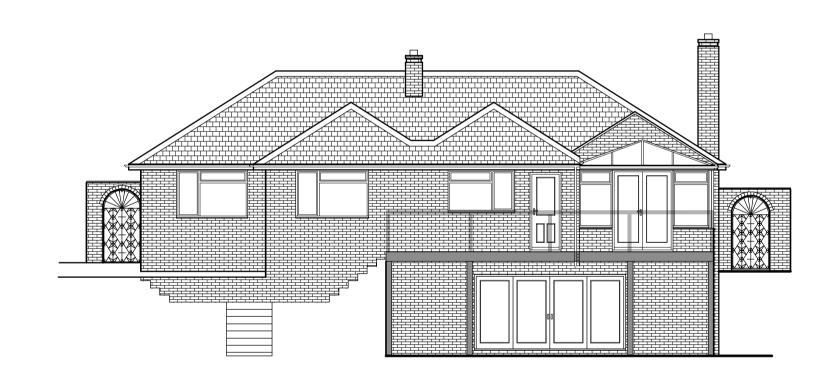
Proposed Lower Ground Floor Plan

1m 2m 3m 4m 5m 6m 7m 8m 9m 10 0 10m



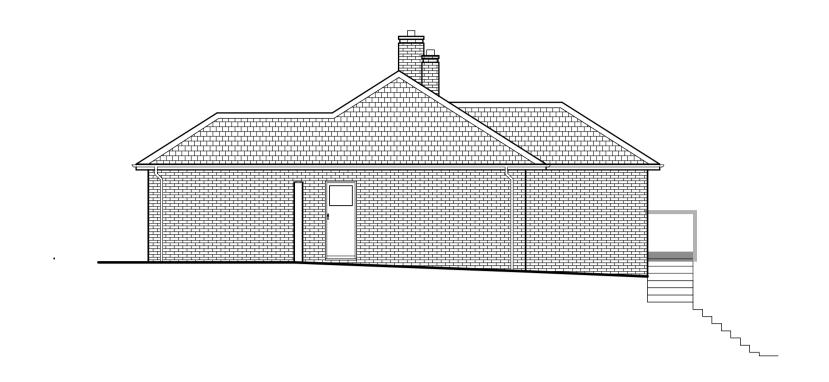


Proposed Front Elevation

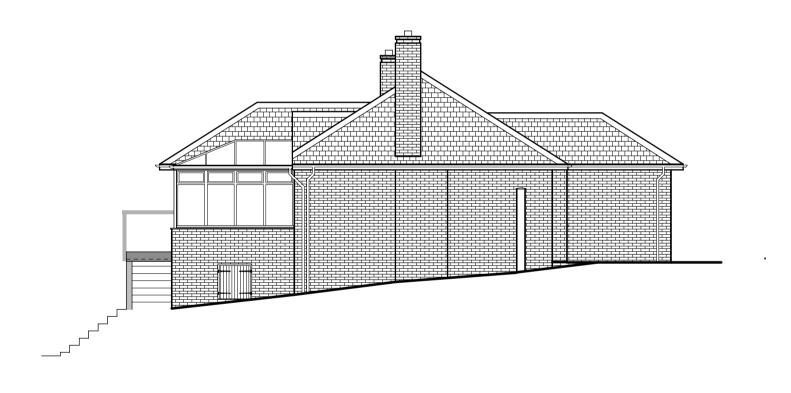


Proposed Rear Elevation

These plans have been produced to a recognized scale and a standard paper size, both shown in the title block. If you have received this drawing as a pdf or similar file type, please check when printing that you have an accurately sized drawing using the scale bar provided.



Proposed Right Side Elevation



Proposed Left Side Elevation

0 1m 2m 3m 4m 5m 6m 7m 8m 9m 10m

1/100 Bar Scale

