

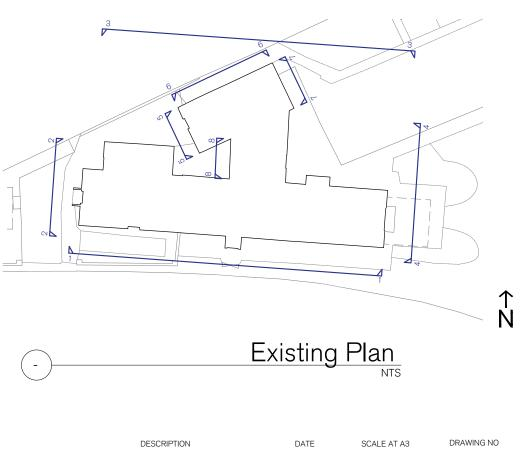
8	E	xisti	ng	Wes	vation uthouse 1:100	
1:100 0 1	2	3	4	<u> </u> 5		J 10m

Note: These drawings are for the purposes of planning application only and are not intended to be used as construction information.



--

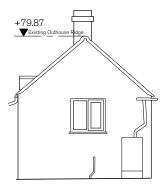
-



PROJECT 9 & 10 Chorleywood Bottom	
Chorleywood	
WD3 5JB	

DESCRIPTION Existing Elevations Page 2 of 2 House & Outhouse

CLIENT Zenab Haji-Ismail





Mar 2021

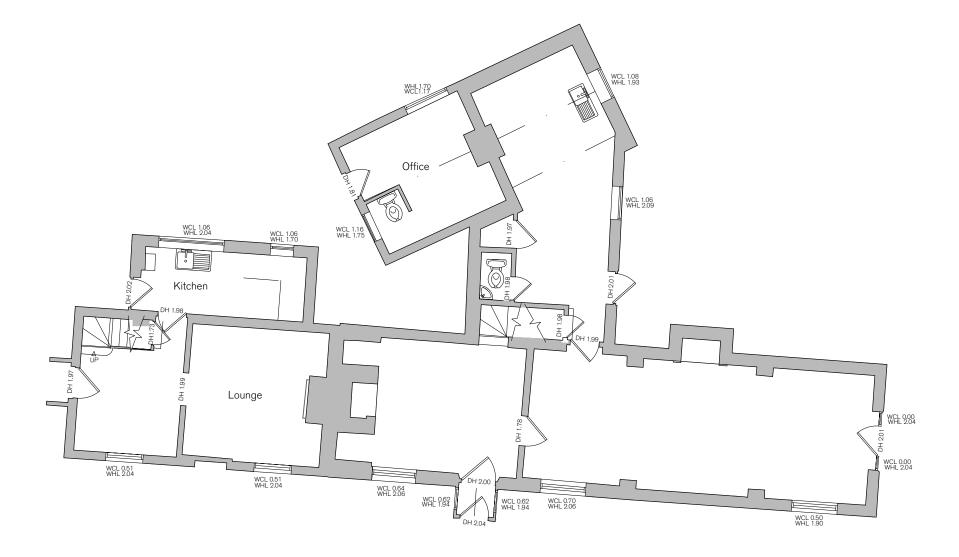
SCALE AT A3 1:100

DRAWING NO PL08

REV

STATUS PLANNING

-





Ground Floor Existing Areas

GEA No. 10 = 51.5	GEA No. 9 = 89.6
GIA No. 10 = 41.4	GIA No. 9 = 70.4



Note: These drawings are for the purposes of planning application only and are not intended to be used as construction information.

REV.	ISSUED	DESCRIPTION
-	-	-

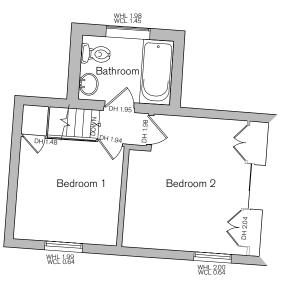
- - -

2 No

First Floor Existing Areas GEA No. 10 = 33.6 GIA No. 10 = 27.3

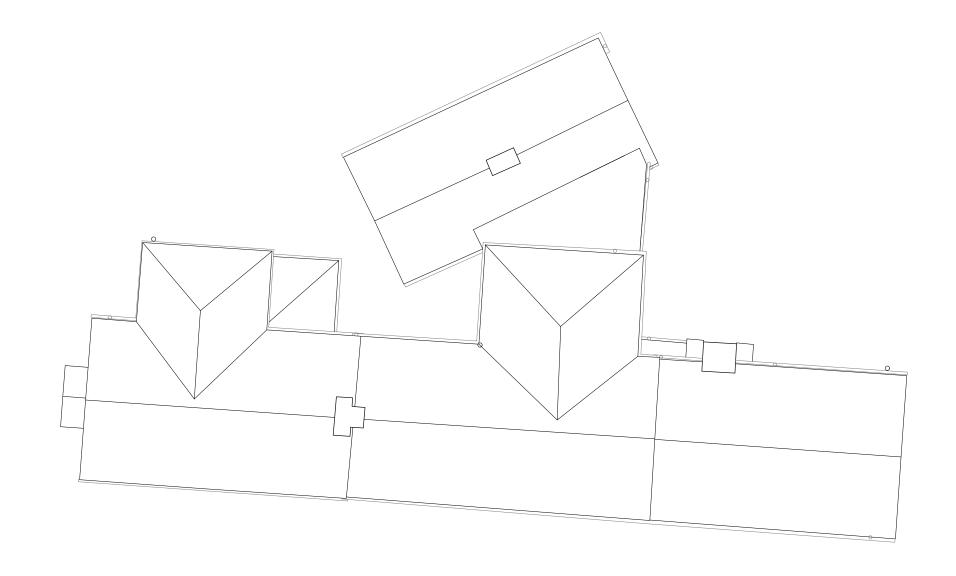
PROJECT 9 & 10 Chorleywood Bottom Chorleywood WD3 5JB

_{CLIENT} Zenab Haji-Ismail

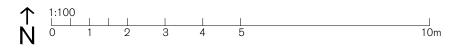


No.10 - Existing First Floor Plan

Floors	date	SCALE AT A3	DRAWING NO	
	MAR 2021	1:100	PL.02	
-10015	status PLANNING		REV -	







DESCRIPTION REV. ISSUED A 14/05/2021 Revised title.

--

PROJECT 9 & 10 Chorleywood Bottom Chorleywood WD3 5JB

DESCRIPTION Existing Roof Plan -

CLIENT Zenab Haji-Ismail

Note: These drawings are for the purposes of planning application only and are not intended to be used as construction information.

DATE

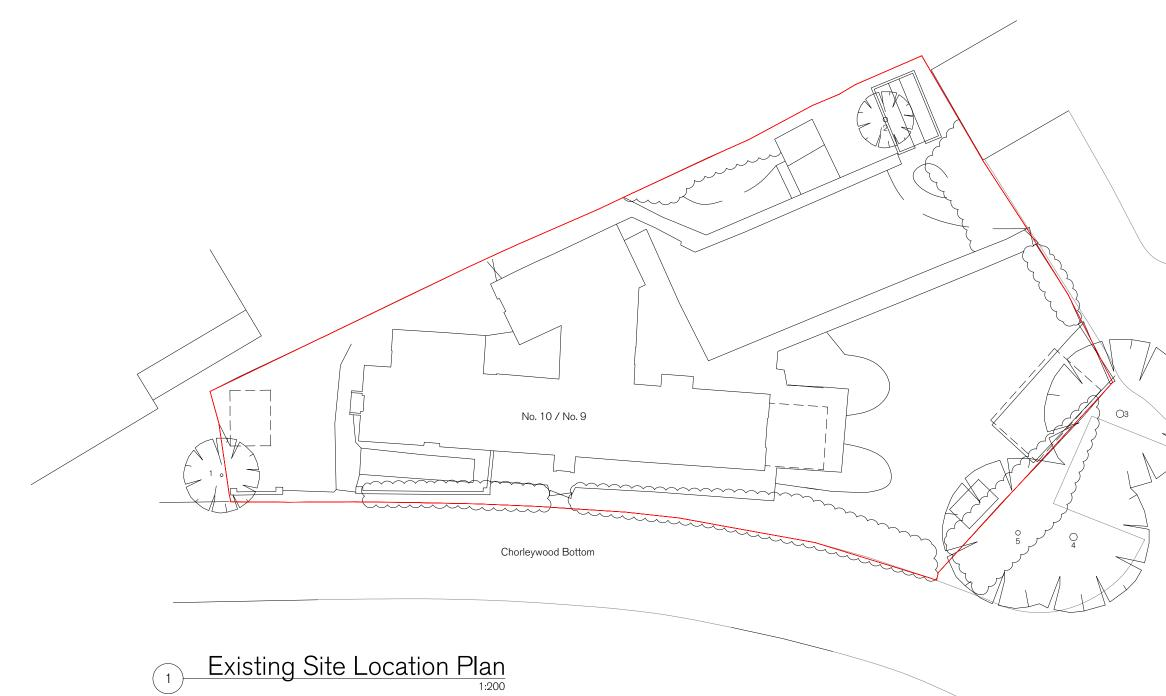
SCALE AT A3 MAR 2021 1:100

DRAWING NO PL03

REV

А

STATUS PLANNING







KEY

Application boundary

DATE MAR 2021 1:200

SCALE AT A3

DRAWING NO PL.01

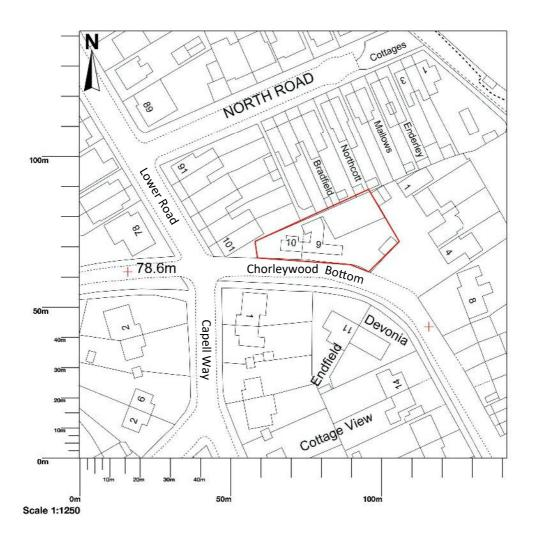
STATUS PLANNING REV

-

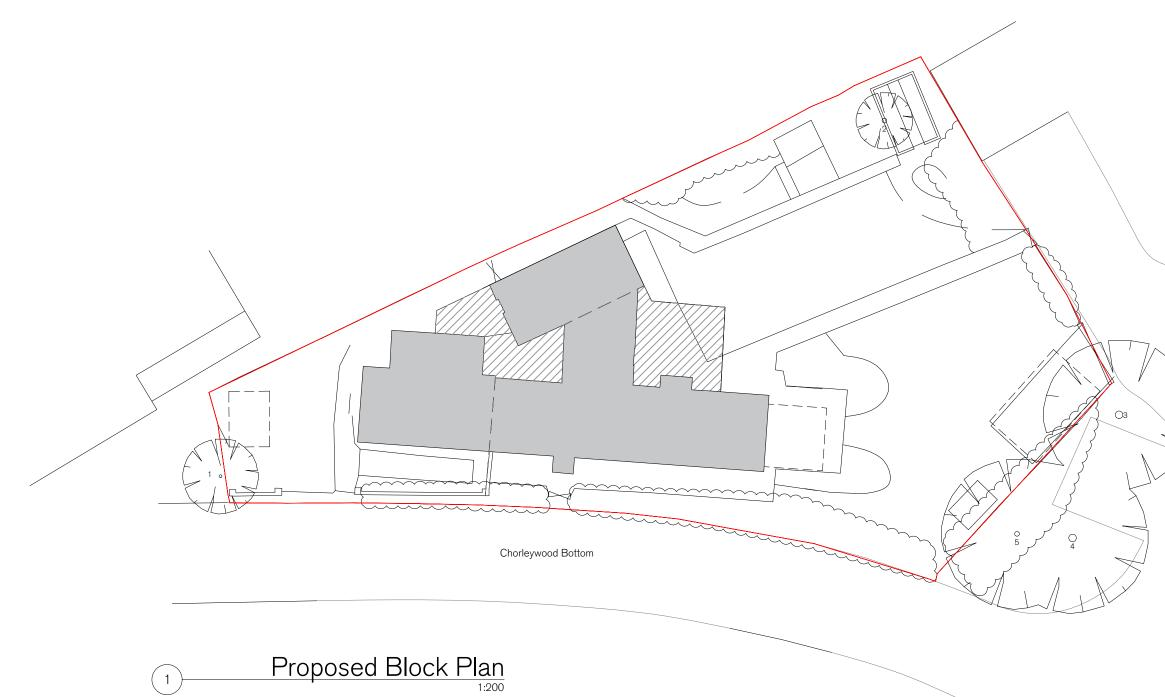




9

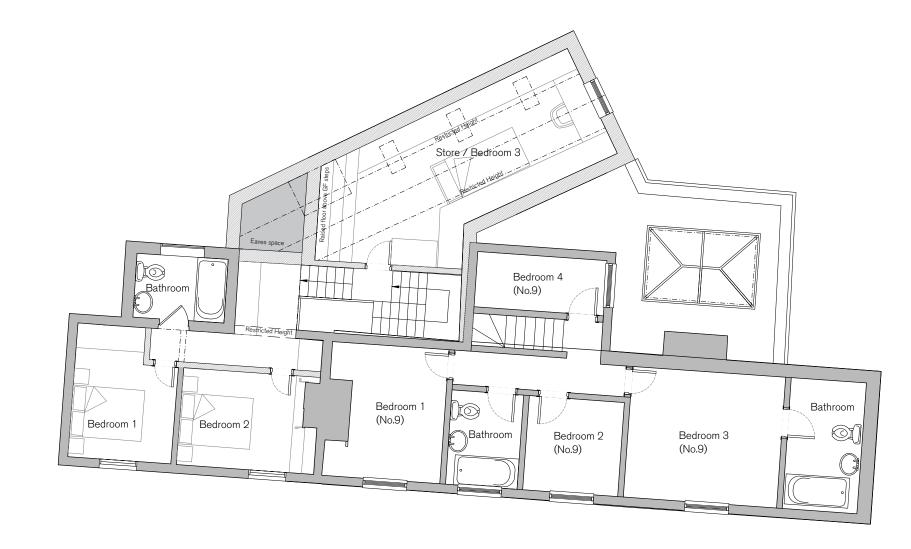


Map area bounded by: 502635,195744 502777,195886. Produced on 04 May 2021 from the OS National Geographic Database. Reproduction in whole or part is prohibited without the prior permission of Ordnance Survey. © Crown copyright 2021. Supplied by UKPlanningMaps.com a licensed OS partner (100054135). Unique plan reference: p2cuk/623787/845769









Proposed First Floor Plan 1:100 1

First Floor Existing Areas (approx) No. 10 = 25 sqm

First Floor Proposed Areas (approx) No. 10 = 49 sqm



Note: These drawings are for the purposes of planning application only and are not intended to be used as construction information.

ISSUED DESCRIPTION REV. А

-

14/05/2021 Addition of room names

-

B 06/10/2021 Extension roof lowered by 600mm

PROJECT 9 & 10 Chorleywood Bottom Chorleywood WD3 5JB

DESCRIPTION Proposed First Floor Plan

CLIENT

Zenab Haji-Ismail

DATE MAR 2021

STATUS

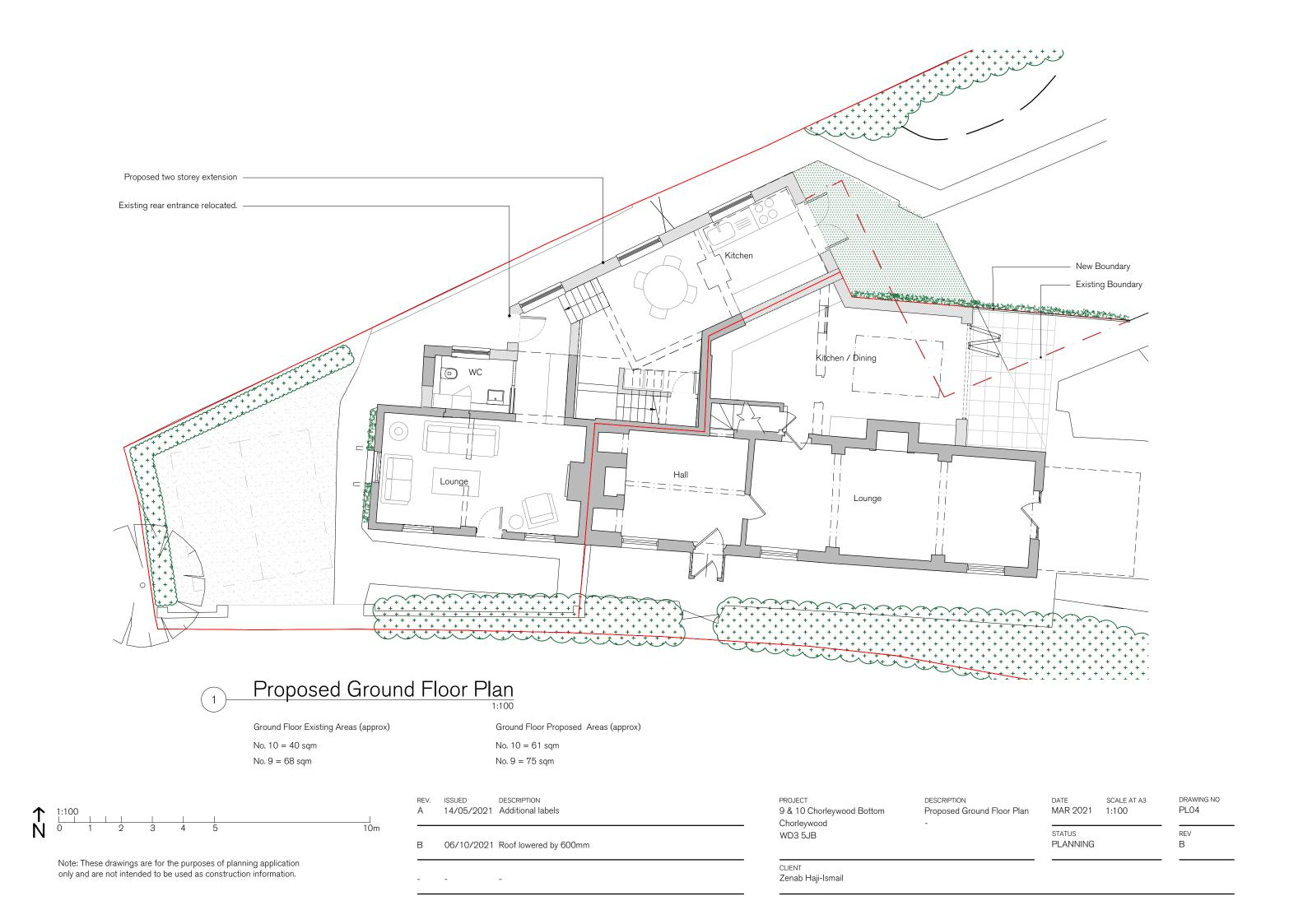
PLANNING

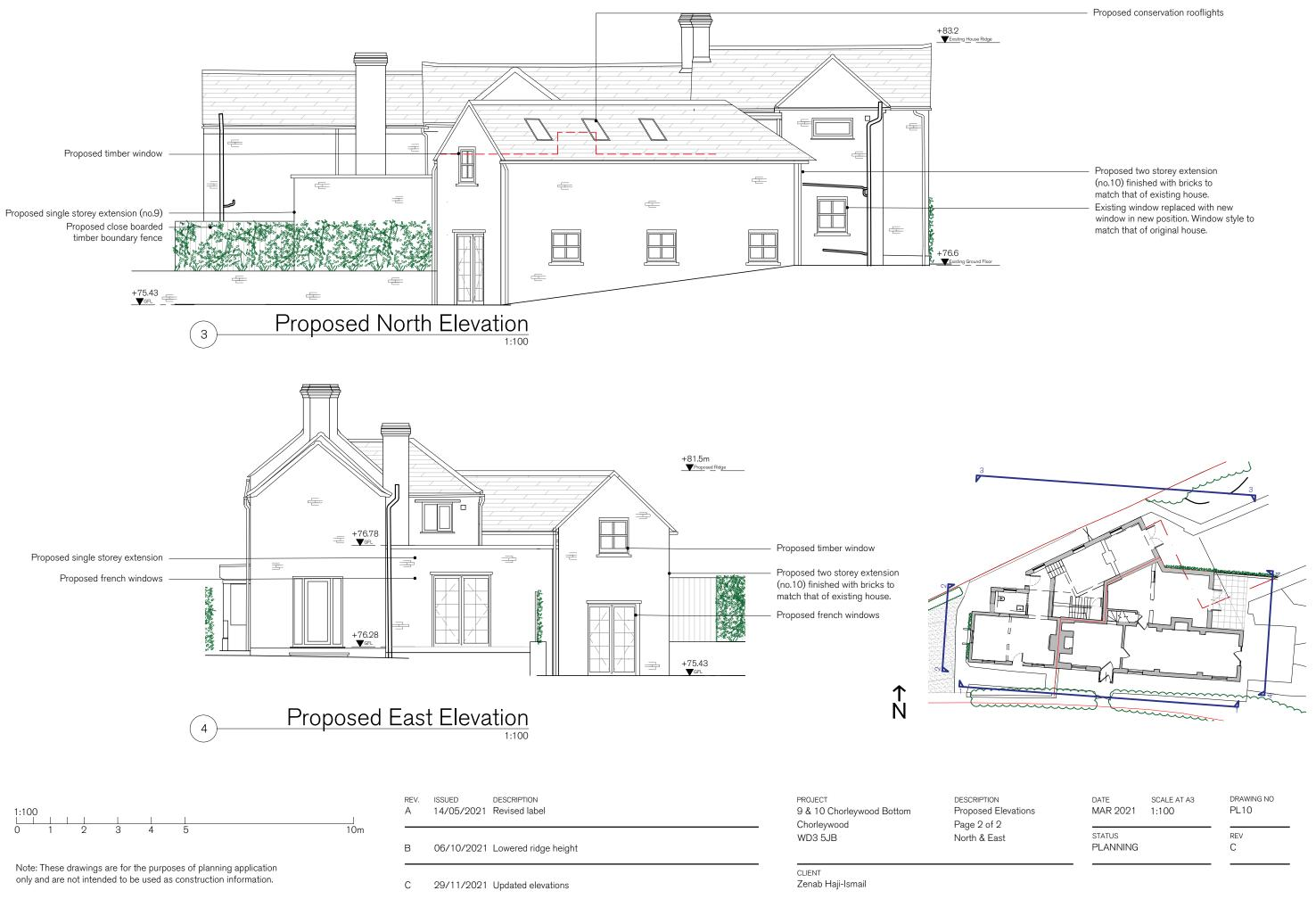
SCALE AT A3 1:100

DRAWING NO

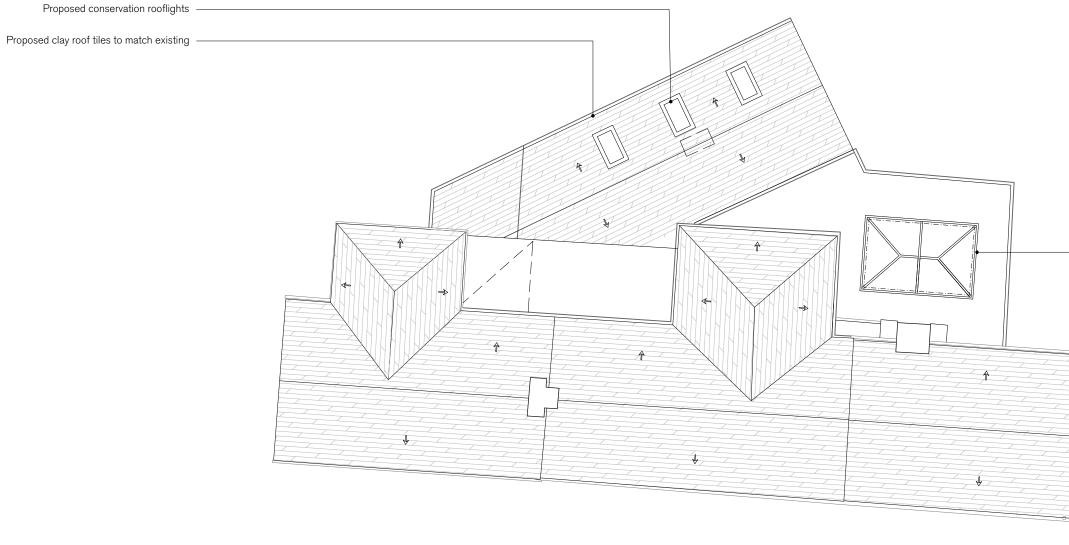
REV В

PL05





tions	date	SCALE AT A3	drawing no
	MAR 2021	1:100	PL10
	status PLANNING		rev C







DESCRIPTION REV. ISSUED 06/10/2021 Revised roof А

-_

-

--

PROJECT 9 & 10 Chorleywood Bottom Chorleywood WD3 5JB

DESCRIPTION Proposed Roof

CLIENT

Zenab Haji-Ismail

Note: These drawings are for the purposes of planning application only and are not intended to be used as construction information.

Proposed flat roof with roof lantern



Plan	

DATE

SCALE AT A3 MAR 2021 1:100

STATUS PLANNING DRAWING NO PL06

REV А

