



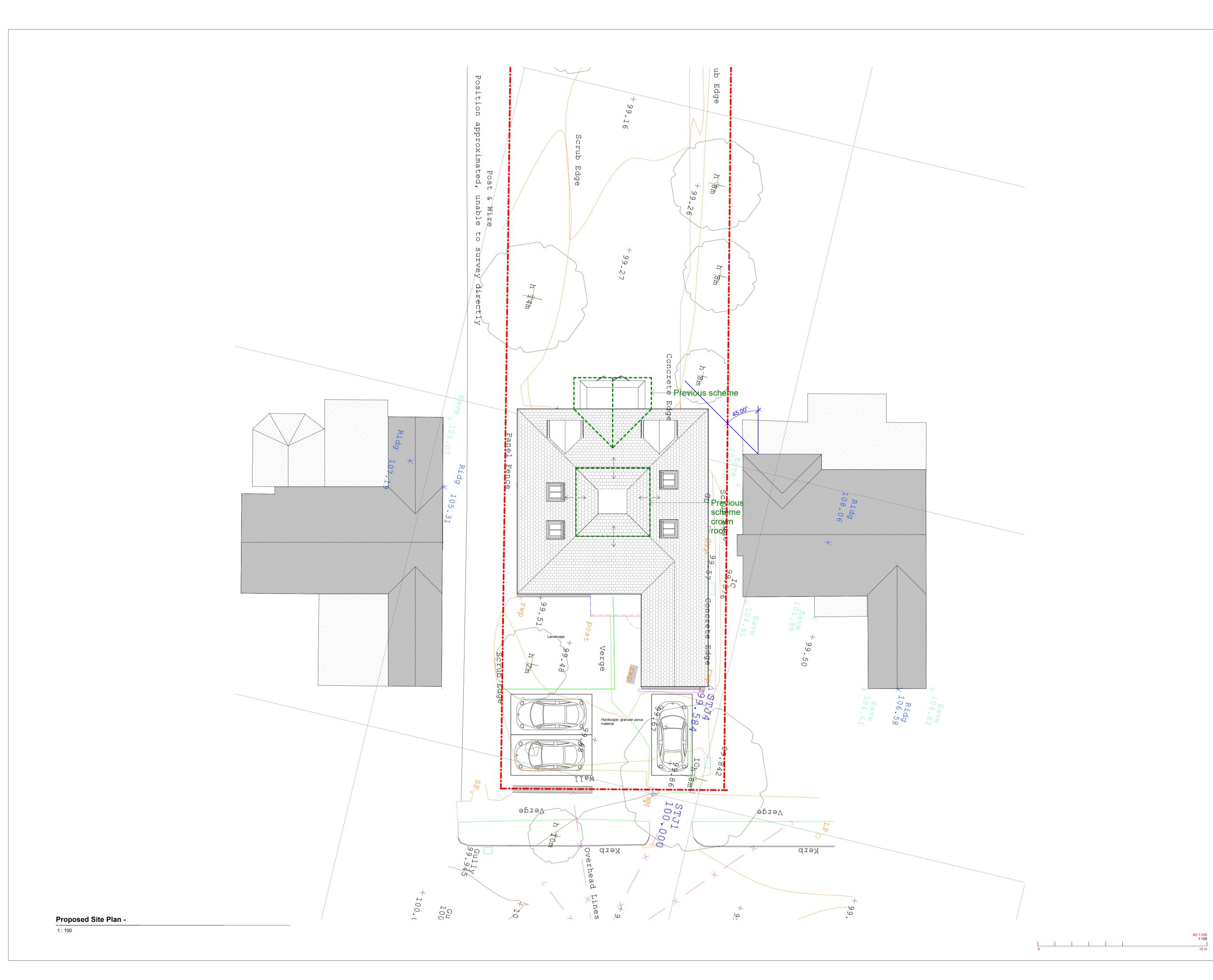
0 Scale 1:1250 50m 100m

PROJECT				
51 St Mary's Ave, Northwood HA6 3AY				
	Drawn By	PG	Date	19.07.21
DRAWING	Approved By	JS	Scale	1:1250 @ A4
Location Plan	Drawing No.		Rev.	
LUCATION FIAM	5828_A099			

### SEABROOK ARCHITECTS

#### CHARTERED ARCHITECTS

The Studio Barn, Bury Farm Courtyard, Pednor Road, Chesham, Bucks HP5 2JU Tel: 01494 778918 Fax: 01494 770620 e-mail: gsp@gsparchitects.co.uk



Amendments/Notes

Rev Description Date by

A Amendments made to Planner's comments 20.09.21 PG

B Amendments made to Planner's comments 02.11.21 PG

### DO NOT USE FOR DETAILED DESIGN.

All dimensions and levels to be checked on site by contractor prior to preparation of shop drawings and commencement of work on site.

Dimensions MUST NOT be scaled from this drawing.

This drawing and the copyrights and patents therein are the property of the Architect and may not be used or reproduced without consent.

This drawing is to be read in conjunction with all relevant consultants and/or specialist's drawings/documents and any discrepancies or variations are to be notified to the Architect before the affected work commences.

All works on site are to be carried out fully in accordance with current CDM regulations and recommendations, current Building Regulations, British Standards and Codes of Practice as appropriate.

### Projec

# 51 ST. MARY'S AVENUE NORTHWOOD HA6 3AY

Drawin

Proposed Site Plan with Adjacent Dwellings

# SEABROOK ARCHITECTS

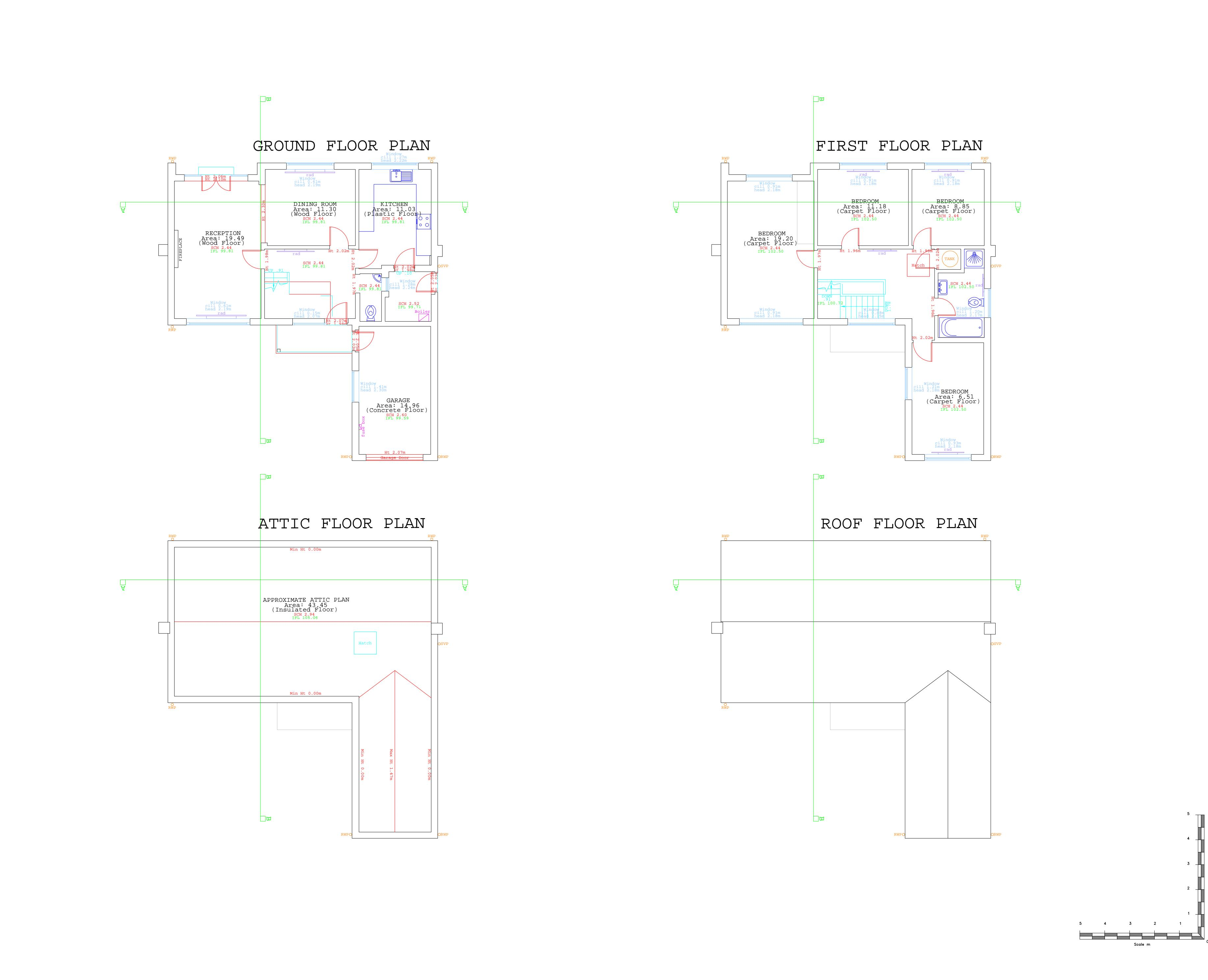
## CHARTERED ARCHITECTS

Unit 17, Chiltern Court, Asheridge Road, Chesham,
Buckinghamshire, HP5 2PX
Tel: 01494 778918
Web: seabrookarchitects.co.uk
e-mail: info@seabrookarchitects.co.uk

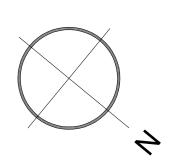
Drawn By PG	Date 25/08/21
Checked By JS	Date 02/11/2021 09:56:32
Approved By JS	Date 02/11/2021 09:56:32

Drawing No. 5828/ A103

B







Legend:

D- A Phone Point
D- A Phone Point
D- H Fused Socket
D- □ Shaver Socket

Extractor FanLantern Light

⊗ Down Light

Light Dimmer Switch
Light Switch

Fixed Lighting

RAD Radiator

Vents

FA × Fire Alarm Button

FI 123.45 Fire Extinguisher

FL 123.45 Floor Level to Datum

FL 123.45 Floor Level to Datum

SCH 2.27 Structural Ceiling Height

FCH 2.27 False Ceiling Height

Notes :

This plan should only be used for its original purpose. SV Surveying Ltd accepts no responsibility for this plan if supplied to any other party other than the original client.

All dimensions / levels should be checked on site prior to design and construction.

The position of electrical points cannot be guaranteed due to access or other restrictions.

treated as approximate only.

Drainage information (where applicable) has been visually inspected from the surface and should be treated as approximate only.

Tree information (where applicable) has been surveyed from ground level and therefore should be

Doors and windows positions have been measured to the structural opening wherever possible.

The survey has been fixed to an arbritary grid.



SV SURVEYS + COMPUTER MODELLING BUILDING SURVEYS + SITE ENGINEERING

SV SURVEYS + SITE ENGINEERING

76B MARKET STREET

ASHBY-DE-LA-ZOUCH

LEICESTERSHIRE

LE65 1AP

Tel 01530 560837 Fax 01530 560123 Email: info@svsurveying.co.uk www.svsurveying.co.uk

SEABROOK ARCHITECTS
51 ST MARYS

MEASURED SITE SURVEY

 Scales
 Drawn/Paper Size

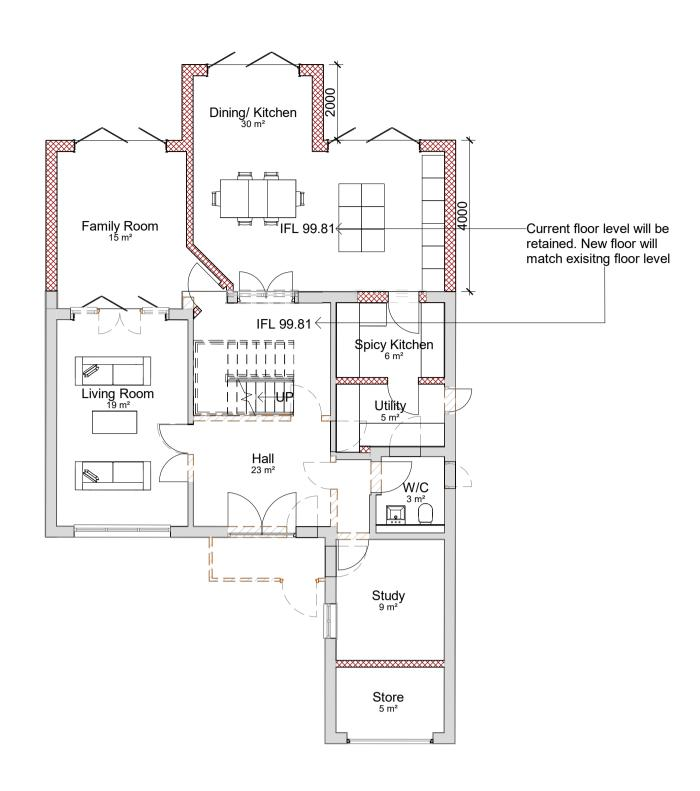
 1:50
 EA/A0

 Survey Date
 Drawing No

 01-06-2021
 21125-21-02

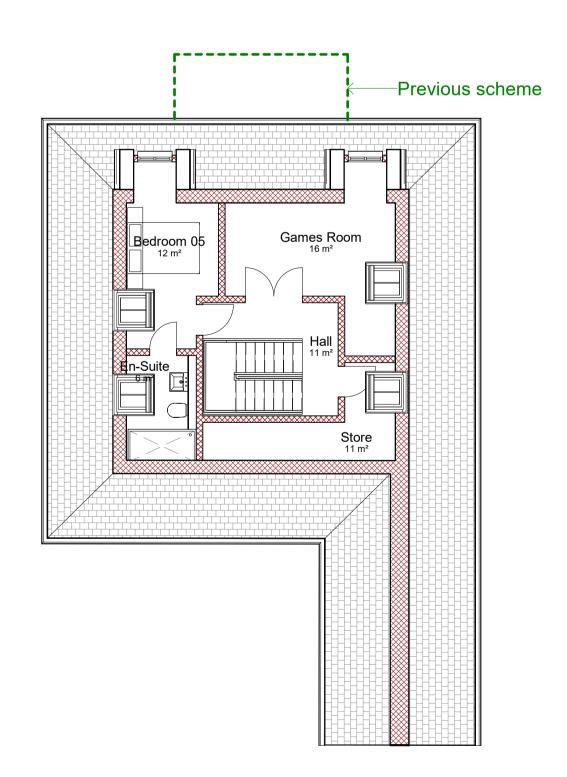
 DO NOT SCALE

 (c) Copyright SV Surveying Ltd 2021.



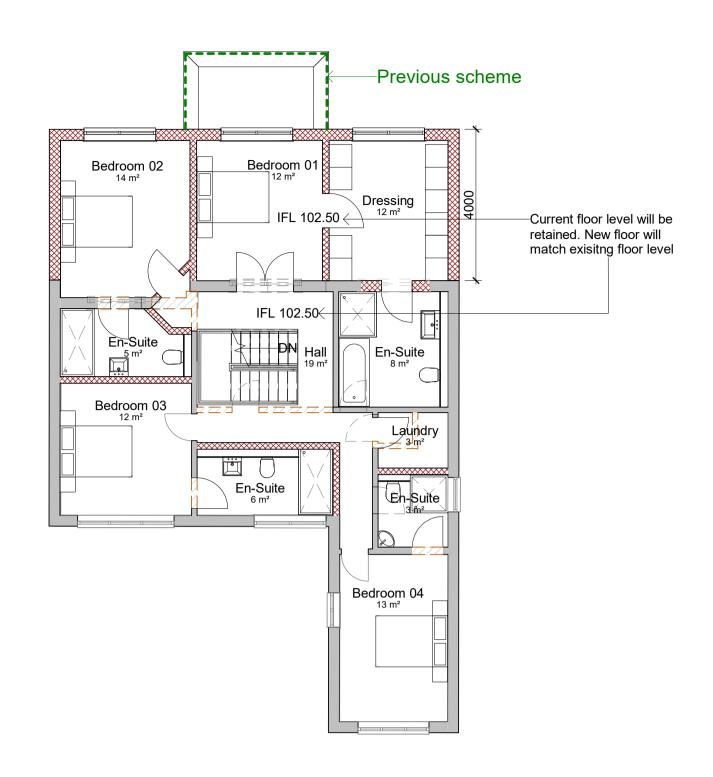
**Ground Floor Level** 

1:100



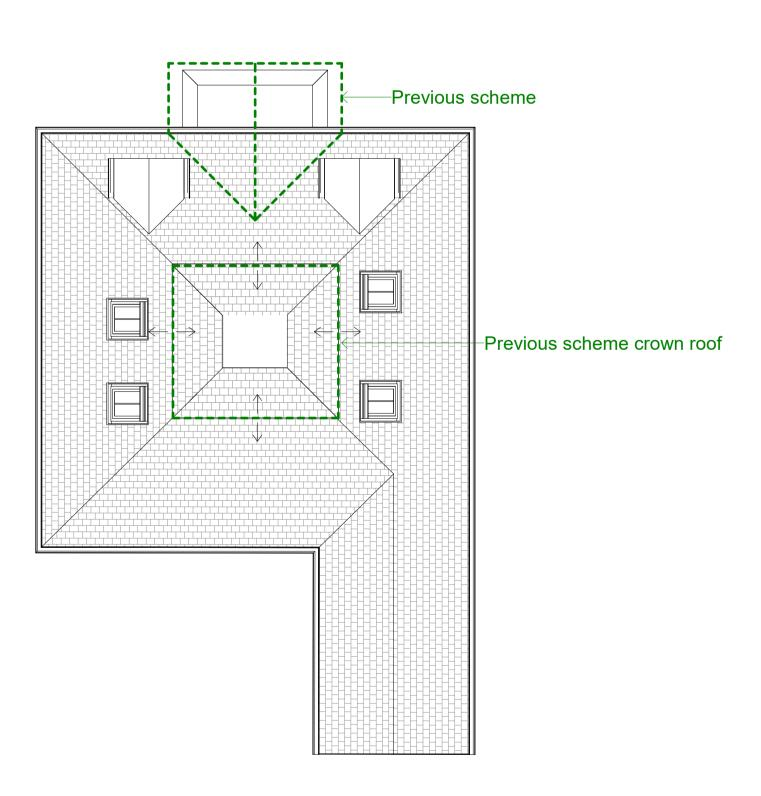
Second Floor Level

1:100



First Floor Level

1:100



Roof Level

: 100

Amendments/Notes

Rev
. Description Date by

A Amendments made to Planner's comments 20.09.21 PG
B Amendments made to Planner's comments 02.11.21 PG

KEY

**EXISTING** 

DEMOLITION

PROPOSED

\_\_\_\_\_

EXISTING BUILDING -----OUTLINE

PREVIOUS SCHEME

DO NOT USE FOR DETAILED DESIGN.

All dimensions and levels to be checked on site by contractor prior to preparation of shop drawings and commencement of work on site.

Dimensions MUST NOT be scaled from this drawing.

-----

This drawing and the copyrights and patents therein are the property of the Architect and may not be used or reproduced without consent.

This drawing is to be read in conjunction with all relevant

consultants and/or specialist's drawings/documents and any discrepancies or variations are to be notified to the Architect before the affected work commences.

All works on site are to be carried out fully in accordance

All works on site are to be carried out fully in accordance with current CDM regulations and recommendations, current Building Regulations, British Standards and Codes of Practice as appropriate.

Projec

51 ST. MARY'S AVENUE NORTHWOOD HA6 3AY

Drawing

PROPOSED PLANS

SEABROOK ARCHITECTS

CHARTERED ARCHITECTS

Unit 17, Chiltern Court, Asheridge Road, Chesham,
Buckinghamshire, HP5 2PX
Tel: 01494 778918
Web: seabrookarchitects.co.uk
e-mail: info@seabrookarchitects.co.uk

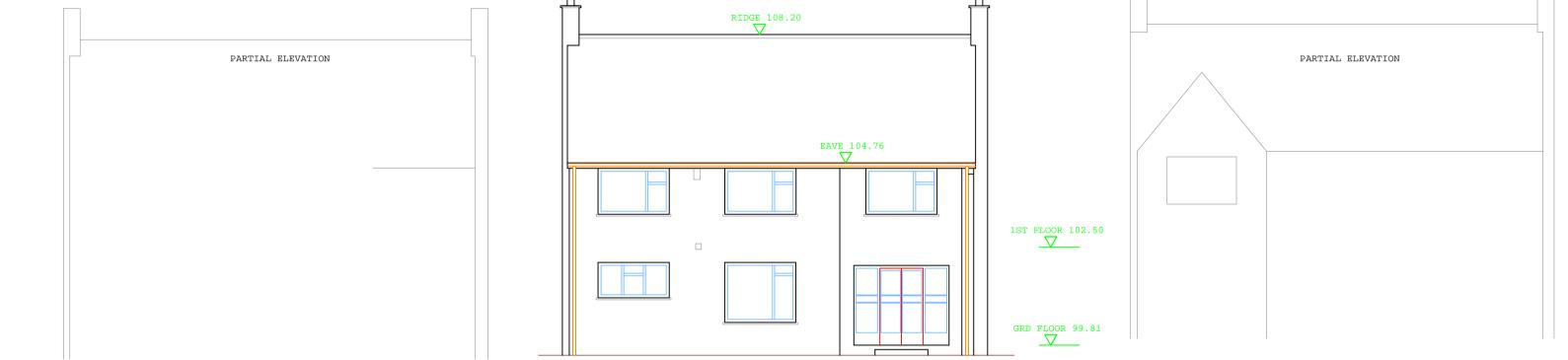
Drawn By PG	Date 11/06/2021
Checked By JS	Date 02/11/2021 10:03:20
Approved By JS	Date 02/11/2021 10:03:20

Drawing No. 5828/ A101

Rev.



RIDGE 108.20



REAR ELEVATOOM

DATUM LEVEL = 99.00m

\_\_\_\_\_\_



SECTION B-B

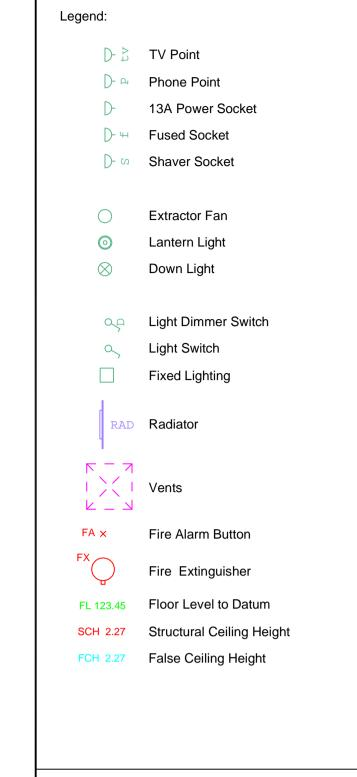
DATUM LEVEL = 99.00m

DATUM LEVEL = 99.00m

SECTION A-A

Chartered Institution of CIVIL ENGINEERING SURVEYORS





#### Notes :

This plan should only be used for its original purpose. SV Surveying Ltd accepts no responsibility for this plan if supplied to any other party other than the original client.

All dimensions / levels should be checked on site prior to design and construction.

The position of electrical points cannot be guaranteed due to access or other restrictions.

Drainage information (where applicable) has been visually inspected from the surface and should be treated as approximate only.

Tree information (where applicable) has been surveyed from ground level and therefore should be treated as approximate only.

Doors and windows positions have been measured to the structural opening wherever possible.

The survey has been fixed to an arbritary grid.



LAND SURVEYS + COMPUTER MODELLING BUILDING SURVEYS + SITE ENGINEERING SV SURVEYS + SITE ENGINEERING T6B MARKET STREET

ASHBY-DE-LA-ZOUCH LEICESTERSHIRE LE65 1AP

Tel 01530 560837 Fax 01530 560123 Email: info@svsurveying.co.uk www.svsurveying.co.uk

Projec

# SEABROOK ARCHITECTS 51 ST MARYS

Drawing

MEASURED SITE SURVEY

(c) Copyright SV Surveying Ltd 2021

Scales	Drawn/Paper Size
1:100	EA/A1
Survey Date	Drawing No
01-06-2021	21125-21-03
DO NOT	SCALE



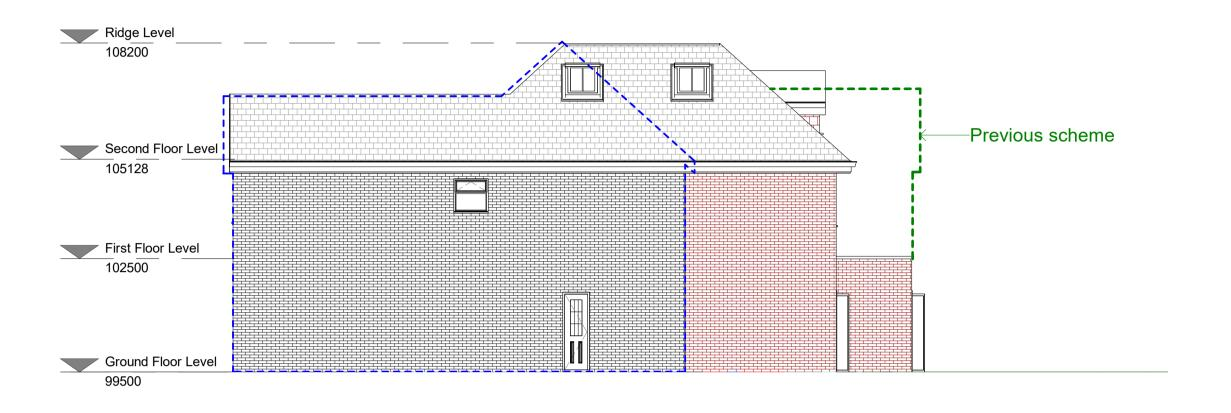
**Proposed Front Elevation** 

1:100



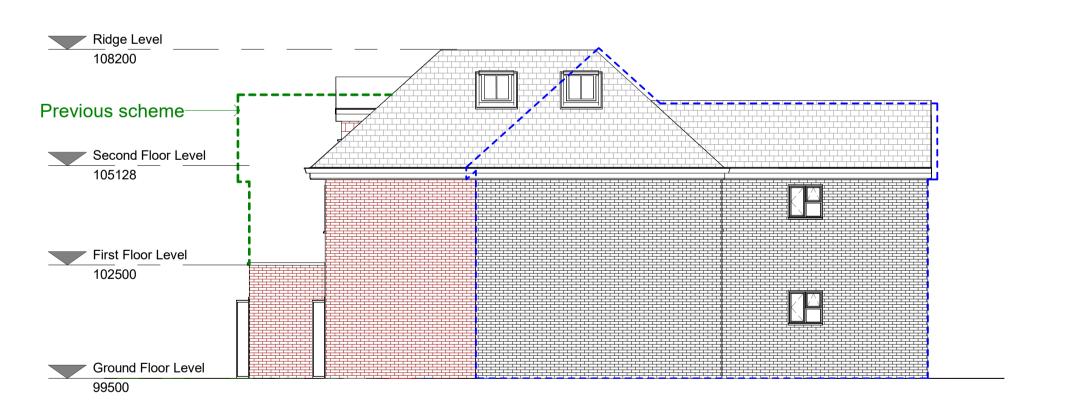
**Proposed Rear Elevation** 

1 : 100



Proposed Side 01 Elevation

1:100



Proposed Side 02 Elevvation

1:100

Amendments/Notes

Description

Date by

Amendments made to Planner's comments 20.09.21 PG

KEY

**EXISTING** 

DEMOLITION

PROPOSED

EXISTING BUILDING -----

OUTLINE

PREVIOUS SCHEME -----

All dimensions and levels to be checked on site by contractor prior to preparation of shop drawings and commencement of work on site.

Dimensions MUST NOT be scaled from this drawing.

This drawing and the copyrights and patents therein are the property of the Architect and may not be used or reproduced without consent.

This drawing is to be read in conjunction with all relevant consultants and/or specialist's drawings/documents and any discrepancies or variations are to be notified to the Architect before the affected work commences.

All works on site are to be carried out fully in accordance with current CDM regulations and recommendations, current Building Regulations, British Standards and Codes of Practice as appropriate.

Projec

51 ST. MARY'S AVENUE NORTHWOOD HA6 3AY

Drawing

PROPOSED ELEVATIONS

SEABROOK ARCHITECTS

CHARTERED ARCHITECTS

Unit 17, Chiltern Court, Asheridge Road, Chesham,
Buckinghamshire, HP5 2PX
Tel: 01494 778918
Web: seabrookarchitects.co.uk
e-mail: info@seabrookarchitects.co.uk

 Drawn By
 Author
 Date 06/22/21

 Checked By Checker
 Date 20/09/2021 15:05:32

 Approved By Approver
 Date 20/09/2021 15:05:32

Drawing No. 5828/ A102

Rev.